

# Safe & Secure Bike Parking

- At bus stops (Winlaw, park & pools)
- Covered (dry) parking
- In urban centers
- At markets/events




#### **Bike Racks on Busses**

• Bike/e-bike racks for taxis



# **Support for E-bikes**

- Loan programs (i.e. Nelson)
- Route information/program
- Gear grants (rain, panniers)
- Discussion forum/network



#### **Separated & Safer Bike Lanes**

- Support municipalities
- Kaslo Cooper Creek



# Inter-Community Active Transportation Paths

- Castlegar-Nelson feasibility study
- Silverton-New Denver



# Maintenance for Active Transportation Paths

- Sweeping dust/gravel
- Clearing snow
- Resurfacing (i.e. New Denver - Rosebury)



# Non-Motorized Active Transportation Routes

• (i.e. Nelson-Salmo rail trail)




#### **Bus Shelters & Benches**

• (i.e. @ Nelson Hospital)



# Ridesharing

- Rural ride-hailing service
- Kootenay Carshare (Air Carshare)
- Kootenay Rideshare
- Bike/Scooter share?
- Low-speed, small, AWD vehicles
- Autonomous vehicles?



# **Shuttle Services**


- Castlegar airport to Kelowna, etc.
- Whitewater Ski Resort
- Spokane winter shuttles
- Volunteer driver programs



#### **Improved Public Transit**

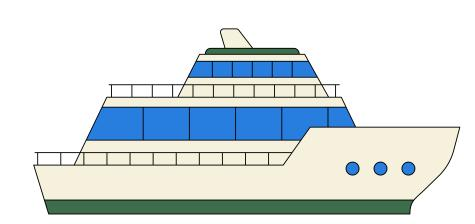
- Increased routes & # of trips
- Intercommunity routes (i.e. Nakusp-Nelson, Silverton-New Denver, Nakusp Revelstoke)
- On-demand transit?
- Bus driver training
- Trains?






#### **Bus Pass Program**

- For low-income and limited access groups/demographics
- Partner with large large employers/businesses



# **Kootenay Bay Ferry**

- Advocate for electrification
- Consider rerouting for efficiency



### **Zero Emission Vehicle Support**

- Coordinate charger/fuelling network
- Advocate/support ZEV purchases (commercial &/or residential)



### **Collaborative Working Group**

- Collective funding applications
- Regular meetings
- Robust initiatives
- Intercommunity projects
- Diverse skillsets, capacities, perspectives
- Seek collaboration opportunities with regional organizations (Motl, BC Transit, etc.)
- Outreach & educational campaigns



#### **Multi-Modal Hubs**

- Locate at key transportation nodes (i.e. community halls)
- Parking availability
- Nelson/regional Transit Service Hub

### Focus on Equitable, Accessible Transportation

- Medical services shuttles (Arrow & Slocan Lake Community Services, Lower Kootenay Band Electric Health Shuttle))
- Senior support programs (Castlegar & District Community Service Society- volunteer driver program)
- Kootenay Employment Service Society (Salmo affordable Housing Transportation Study)
- Community Futures Rural Ride Hailing Study



# **Transportation Phone App**

- Route information/planning
- Transit times
- Mode options



# Local Government Transportation Policy & Planning

- Municipal Active/Multi-Modal Transportation Plans
- Develop a Regional Transportation Service or Strategy, dedicate supports (\$, staff, etc.)
- Inter-regional collaboration (i.e. Carbon Neutral Kootenays, Accelerate Kootenays)
- Leverage opportunities to collaborate with regional organizations (Motl, BC Transit, etc.)
- Policy developments/updates to support active/low carbon transportation (i.e. bike parking, pathway connections, EV chargers, parking relaxations for carshare installs, etc.



# **Transportation Ecosystem Map**

- Displays route/mode options
- Help ID gaps & nodes
- Support planning efforts