ELECTORAL AREAS F, I, J AND K

REGIONAL DISTRICT OF CENTRAL KOOTENAY ZONING BYLAW NO. 1675, 2004

REGIONAL DISTRICT OF CENTRAL KOOTENAY ZONING BYLAW No. 1675, 2004

THIS CONSOLIDATED COPY IS FOR CONVENIENCE ONLY AND HAS NO LEGAL SANCTION

LIST OF AMENDMENTS TO REGIONAL DISTRICT OF CENTRAL KOOTENAY ZONING BYLAW No. 1675, 2004 UP TO (see date at bottom of last page of amendments) WHICH ARE INCLUDED IN THIS CONSOLIDATED VERSION OF THE BYLAW

| Bylaw No. File No. | Adopted | Amendment | Purpose |
|---|---------------------|--|---|
| 1698 Z0405A-1173.000 Wynndel Box | January 22, 2005 | Re-designate PID 016-364-694 Pcl 2 (Expl. Plan 14020I) DL 191, KD; and PID 005-212-260 Pcl A (RP 43715I) of Pcl 4 (27388I) DL 191 from Country Residential (R2) to Medium Industrial (M2). | To permit subject properties to be utilized as part of the sawmill operation. |
| 1738 4600-24 20503B-1575-1675 78602597000 78602598000 78602617000 78605526000 78604553000 78602715000 78602718000 78602740100 78602781000 78605835100 | August 27, 2005 | Pcl A (RP 43715I) of Pcl 4 operation. (27388I) DL 191 from Country Residential (R2) to Medium Industrial (M2). | |

| Bylaw No. File No. | Adopted | Amendment | Purpose |
|--|----------------------|--|---|
| | | In order to reflect the current us | es of the properties. |
| 1766 | November 26, 2005 | Add Areas I & J into Bylaw. Add Schedule B Include New Division 2 Add Section 605 Sub 4 Add Division 9A Country Residential (R2SA – South Arrow) Add Division 13A Rural Resource (R4SA – South Arrow) Include in Division 5 – Guest Add Division38A Comprehensive Development (CD1) | Include all of Areas I and J into Bylaw |
| 1788 Z0510I-08897.340 Knaack | February 25, 2006 | Include zone in Division 6 Add Division 38B Comprehensive Development (CD2) Re-designate Lot 5, District Lot 7245, Kootenay District Plan 4784, In Trust for School Purposes See DD 14122 (PID 014-833-484) from Institutional (I) to Comprehensive Development (CD2) | To permit subject property to allow uses in zone. |
| 1806 78606319000 Creston Landfill | May 27, 2006 | Re-designate a 3 ha portion of DL 16037 KD PID 014-586-941 from Agriculture 2 (AG2) to Heavy Industrial (M3) | To allow RDCK Waste to subdivide and develop the 3 ha site to provide an alternate access from Mallory Road to the Creston Landfill and locate a weigh scale, scale house and waste transfer station on the subject site. |
| 1833 70910065060 Vicars | November 25, 2006 | Re-designate Lot 2, District Lot 12370, Kootenay District Plan NEP23682 (PID 023-670-975) from Neighbourhood Commercial (C1) to General Commercial (C2) | To allow development of a mini warehouse storage operation. Development Permit required |
| 1798 70909034000 Arrow Lakeside Resort | January 27, 2007 | Add "Mixed Use Developments" to the list of "Permitted Uses" identified in Division 23, Section 2300 of the "Tourist Commercial (C3)" zone | To allow development of a condominium complex and marina |

| Bylaw No. File No. | Adopted | Amendment | Purpose |
|---|----------------------|---|--|
| 1873 5100-23 | June 23, 2007 | Schedule B be amended as per Schedule A of Bylaw 1873 Section 619 be amended by adding the Ootischenia Suburban Residential (R1A) zone Division 7, Suburban Residential (R1) zone be amended by adding Ootischenia Suburban Residential (R1A) zone | Ootischenia Planning Review |
| 1818 Z0601B-04391.000 J.H. Huscroft Sawmill | August 25, 2007 | Re-designate Lots 1 and 2, Plan 5104 and Pcl A (see 124108I) of Lot 25, Plan 1455, all DL 3864 from Suburban Residential (R1) to Medium Industrial (M2) and rezoning Lot 1, DL 3864, Plan NEP76811 from Heavy Industrial (M3) to Medium Industrial (M2) NOTE property is now consolidated to: Lot A, District Lot 3864, KD, Plan NEP84365 | To allow for removal of the homes on the properties and consolidate the lots with the existing J.H. Huscroft Sawmill. |
| 1916 Z0709C-02284.000 | October 27, 2007 | Re-designate a roughly 10 ha portion of a property legally described as Lot 1, District Lot 774, KD, Plan 11059 (PID 011- 724-340) from Agriculture 3 (AG3) to Light Industrial (M1) | To accommodate the existing potato processing operation as well as a proposed commercial scale water bottling business. |
| 1892 Z0702A-01476.000 Craven | February 23, 2008 | Re-designate Lot 28, District Lot 279, KD, Plan 1391, Except that part lying east of Cory Road as shown on said Plan (PID 015-722-228) from Country Residential (R2) to Suburban Residential (R1) | To allow an 8 lot residential subdivision of the property. |
| 1926 4600-26 (07) | February 23, 2008 | Text amendment to wording in Section 603.5 | Adding "or is within the ALR or created under Section 946 of the Local Government Act" to Section 603.5 – reduction of minimum lot size for a single lot for subdivision within the ALR. |
| 1980 Z0803J-07285.100 McCarthy | July 26, 2008 | Re-designate PID 025-798-031 & 025-798-049 – Lots 1 & 2, Plan NEP74484, District Lot 4598 from General | To potentially allow the applicant to subdivide 2 lots with on-site services or |

| Bylaw No. File No. | Adopted | Amendment | Purpose |
|---|-----------------------|--|--|
| | | Commercial (C2) to Ootischenia Suburban Residential (R1A) | up to 10 lots on community water and sewer. |
| 1575 Z0814B-04467.000 Petersen | September 20, 2008 | Re-designate PID 016-342-139 – The Southwest Quarter of the North Half of Sublot 4, District Lot 4592, Kootenay District Plan X30, Except Parcel A (Reference Plan 58359I) and Parcel B (Reference Plan 82789I) from Agriculture 2 (AG2) to Agriculture 1 (AG 1) | To accommodate subdivision of the property into two equal lots of 5.35 hectares (13.2 acres). |
| 1949 Z0713I-01586.100 South East Fire | September 20, 2008 | Re-Designate PID 015-885-844 – Lot 3, District Lot 302A, Kootenay District, Plan 1318, Except part included in Plan 12613 from Country Residential (R2I) to Institutional (I) Site Specific - Division 32, Institutional Permitted Uses, 3200, "Government Offices" be added as a permitted use; and - Division 5, Interpretation — GOVERNMENT OFFICES means an office where government employees work. | To permit a Provincial administrative building, and associated uses for the Ministry of Forests Protection Branch. |
| 1985 Z0813B-04300.100 Gerlinsky | October 25, 2008 | Re-designate PID 005-204-569 – Lot 1, District Lot 2546, Kootenay District Plan 13762 from Neighborhood Commercial (C1) to Suburban Residential (R1) | To allow for the placement of an additional single family dwelling on the property for a relative. |
| 1973 4600-27-Z0802-RDCK-MTI | December 13, 2008 | Amend Enforcement Regulations | To allow Municipal Ticketing on violations to the bylaw. |
| 2046 Z0905B-04591.160 Smith | June 25, 2009 | Rezoning a 2.0 ha (4.94 acre) portion of PID 013-669-630 – Lot 1, District Lot 4592, Kootenay District Plan 18348 from Heavy Industrial (M3) to Country Residential (R2) and the remaining 6 ha (14.82 acre) portion of the subject property from Heavy Industrial (M3) to Medium Industrial (M2). | To allow for future subdivision of the property into several 1 ha (2.47 acre) parcels appropriate for both residential and industrial use. |

| Bylaw No. File No. | Adopted | Amendment | Purpose |
|-----------------------------------|----------------------|---|---|
| 2010 4600-28-Z0821 | June 25, 2009 | Add definitions for: Accessory Building or Structure and Principal Dwelling; delete and replace Schedule 'A' Division 7 Suburban Residential (R1), Development Regulations 701, 8 | To clarify the intent, size and number of accessory buildings or structures in the R1 zones. |
| 1822 Z0602J-10064.005 Woods | June 25, 2009 | Rezoning a 9.6 ha portion of a property legally described as District Lot 12367, Except Parts included in Plans 5198, 10912, 14116, 14228, NEP21786, NEP62159, R256 and NEP79251 (PID 007-740-069) from Rural Residential (R3) to Country Residential (R2) | To allow for the subdivision of the property to a maximum of nine 1 ha Country Residential lots. |
| 2057 | November 26, 2009 | Add Area K into Bylaw. Add Schedule B Include New Division 2 Add Division 9B Suburban Residential K (R1K) Add Division 9B Country Residential K (R2K) Add Division12B Rural Residential K (R3K) Add Division 13B Rural Resource K (R4K) Add Division 15A Seasonal Residential (R7) Add Division 20A Agriculture 4 K (AG4K) Add Division 25A Small Scale Tourism Accommodation K (C5K) Add Division 25B Resort Commercial (C6) | Include all of Area K into Bylaw |
| 2038 4600-29-Z0904 | December 10, 2009 | Amend AG1 1600, 1601 7, 1601 9 Amend AG2 1700, 1701 7, 1701 9 Amend AG2-A 1800, 1801 6, 1801 8 Amend AG3 1900, 1901 7, 1901 9 Amend AG4 2000, 2001 7, 2001 12 | The amendments include language that supports small scale food processing in the RDCK, while protecting residents from the negative impacts of large scale feedlot or abattoir operations, or other large volume, industrial food processing. |
| 2097 4600-31-Z0913 | May 20, 2010 | Add Section 610A Shipping Containers | The amendments include language to allow shipping |

| Bylaw No. File No. | Adopted | Amendment | Purpose |
|---|---------------|---|---|
| | | | containers in all zones with restrictions |
| 2122 4600-20-Z0820K-29105030 Nakusp Greenscapes | May 20, 2010 | Re-designate a 17.20 hectare portion of PID 014-028-085 - District Lot 9152, Kootenay District, Except Plan NEP23532; a 1.10 hectare portion of PID 014-028-051 - District Lot 9149, Kootenay District; and a 8.75 hectare portion of PID 005-543-894 - District Lot 7896, Kootenay District, Except Plans 5875 and 17277 from Open Space (OS) to Rural Residential K (R3K) | To allow an 11 lot subdivision along Alexander Road |
| 2125 | May 20, 2010 | Amend "Accessory" definition | To permit <u>any size</u> of accessory building or structure as noted in Division 5 – Accessory, in the Country Residential (R2), and Rural Residential (R3) designations |
| 2110 4600-20-Z0914K-Block | June 24, 2010 | Lot A, DL 100 & 2451, Plan 23675 — C3 to R7 DL 2451, except Plans 9709, NEP22912, NEP79667 — R1 to R7 Lot C, DL 397, Plan NEP65355, exc. Plan NEP71611 — R2K to R3K Lot A, DL 397, Plan NEP76869 — R2K to R3K Lot 114, DL 397, Plan 980, exc. Plan NEP76869 — R2K to R3K Lot 115, 116, 117, 118, 119, DL 397, Plan 980 — R2K to R3K Lots 2 & 3, DL 8513, Plan 1331, exc. Plan 10178 — R2K to R1K Lot 4, DL 8513, Plan 1331, exc. Plan 15588 — R2K to R1K Lot 3, DL 8513, Plan 1379 — R2K to R1K Lot A, DL 8513, Plan 1379 — R2K to R1K Lot A, DL 8513, Plan 11930 — R2K to R1K Lot B, DL 8513, Plan 11930 — R2K to R1K | As a result of the adoption of a new Official Community Plan for Electoral Area K and the inclusion of Area K in the RDCK Zoning Bylaw No. 1675. |

| Bylaw No. File No. | Adopted | Amendment | Purpose |
|---|---------------------|--|---|
| | | Sec 22 Twp 69, Pcl A (T16306) exc. Plan NEP63485 – AG2 to R2K Sec 22 Twp 69 Part NE ¼ Part SW of SRW R308 – AG2 to R2K Lot A, DL 183A, Plan NEP23556 – R2K to R1K Lot 2, DL 7604, Plan 918 – R2K to C3 Lot B, Sec 18, Twp 70 Plan NEP89323 – AG4K to R3K Lot A, Sec 18, Twp 70 Plan | |
| 2157 Z1005- 4600_29_Text_Abattoir | July 29, 2010 | 89323 – AG4K to AG2 Amending Schedule 'A' Agricultural Zones to allow for small scale food processing that processes more than 50% of off farm product and limited to livestock processing with specified setbacks. | Text Amendment for small scale food processing |
| 2133 Z0908J-09926.000 | January 13, 2011 | Re-designate PID 013-236-971 – The east Half of the North Half of DL 11917 KD from Rural Residential (R3) to Rural Residential (R3) Site Specific including definition of ANIMAL PHYSICAL REHABILITATION FACILITY | To accommodate an animal rehabilitation facility. |
| 2176 Z1003K-02839.000 | January 11, 2011 | Re-designate a 22 ha (55 acre) portion of the property legally described as PID 005-517-966, District Lot 8186, Kootenay District, Except Parcel A (Explanatory Plan 85896I) from Institutional (I) to Resort Commercial (C6) | To recognize existing tourist commercial use following an error in zoning during the Area K OCP review. |
| 2206 4420-20- Z1101A_2205_1178 | May 19, 2011 | Re-designate PID 010-977-732 DL 15727 Kootenay District Except Part Plan 12945 from Country Residential (R2) to Tourist Commercial (C3) | To reflect current tourist commercial operation |
| 2181 4420-20-Z1006B- 04570.000 | June 23, 2011 | Re-designate PID 012-564-842 Lot 2 DL 4592 KD Plan 8148 from Tourist Commercial (C3) to Rural Residential B (R3B) | To accommodate proposed 5 lot residential subdivision |
| 2199 4420-20-Z1007J-10063.020 | June 23, 2011 | Re-designate PID 009-994-360 Lot 2 DL 12366 KD Plan 14472 | To accommodate proposed 2 lot subdivision. |

| Bylaw No. File No. | Adopted | Amendment | Purpose |
|---|-----------------------|--|---|
| | | from Rural Residential (R3) to Country Residential (R2) | |
| 2211 4420-20-Z1102A- 2211_1675 | June 23, 2011 | Application of zoning within the portion of Electoral Area 'A' Boswell | Application of zoning within the portion of Electoral Area 'A' Boswell |
| 2227 4420-20Z1104I-08897.340 | September 22, 2011 | Amendment to Section 3800 Permitted Use to remove 'detached' and replace with 'one dwelling' | To allow for development of a dwelling within an existing structure. |
| 2225 | January 19, 2012 | Add Area F into Bylaw. Add Schedule E Include No. 5 & 6 Division 2 Include No. 302 Division 3 Include No. 5 Section 605 Division 6 Amend No. 12, Section 607 Division 6 Amend Section 619 Division 6 to include R1F and R6F Add Division 7C Suburban Residential F (R1F) Add Division 15B High Density Residential (R6F) Add Division12B Rural Residential K (R3K) | Include all of Area F into Bylaw |
| 2266 4420-20-Z1109B- 03005.000 | April 12, 2012 | Re-designate PID 012-128-147 Lot 7 Block 25 DL 812 KD Plan 1428 from Institutional (I) to Country Residential (R2) | To recognize current use of Lister School property for private residential use |
| 2251 4420-20-Z1107F- 04910.000 | April 12, 2012 | Re-designate PID 016-066-367 Block F DL 917 KD Plan 764 from Country Residential (R2) to Suburban Residential F (R1F) | To facilitate a two lot subdivision |
| 1675 4420-20-Z1108F- BL2264_1675 | May 25, 2012 | Re-designate PID 019-104-782 – Lot B District Lot 787 Kootenay District Plan NEP21895 from Manufactured Home Park (R5) to Multi-Unit Residential (R6) | To recognize proposed use of vacant property adjacent to MHP |
| 2308 4600-20-Z1208F-Z- 2308_OCP2307 | October 18, 2012 | Re-designate the following: Firstly, that portion of Lot 1, District Lot 790, Kootenay District Plan 2449 (PID 008- 874-042) and Lot 2, District Lot 790, Kootenay District Plan 2449 (PID 008-874-107) from | To allow for "Light Manufacturing" activities on affected properties in Area F |

| Bylaw No. File No. | Adopted | Amendment | Purpose |
|----------------------------------|-----------------|---|---|
| | | General Commercial (C2) to Light Industrial (M1); Secondly, Lot 1, District Lot | |
| | | 787, Plan EPP14453 (PID 008- | |
| | | 021-171) and Lot 29, District Lot 787, Kootenay District Plan | |
| | | 1329, Parcel A (Reference Plan | |
| | | 56923D) (PID 014-205-645) | |
| | | from General Commercial (C2) | |
| | | to Light Industrial (M1); | |
| | | Thirdly, by re-zoning Lot 1, | |
| | | District Lot 787, Kootenay District Plan 18383 (PID 013- | |
| | | 899-724) from Neighborhood | |
| | | Commercial (C1) to Light | |
| | | Industrial (M1) site specific. | |
| 2385 | June 19, 2014 | Text amendment for inclusion | To recognize 'campground' |
| | | of 'campground' definition and | as an explicit use in the |
| 4600-20-Z1401- | | inclusion as primary 'permitted | Tourist Commercial (C3) |
| Bylaw2385_Gen_HK_Ame | | use' in the Tourist Commercial | zone for clarity and to also |
| nd_1675 | | (C3) zone. Also includes amendments take Areas A, B | remove Areas A, B and C from the Bylaw. |
| | | and C out of the Bylaw as they | Hom the bylaw. |
| | | have been repealed from this | |
| | | Bylaw as of November 2013. | |
| 2400 | July 17, 2014 | Re-designate a portion of The | To enable the development |
| | | East ½ of Block 3, District Lot | of the property for a |
| Z1414-K-02773.000 | | 8156, Kootenay District Plan | towing operation and |
| | | 846, Except Part Included In SRW Plan 10288 (PID 013-160- | vehicle storage and |
| | | 931) from the Suburban | dismantling. |
| | | Residential (R1K) zone to the | |
| | | Medium Industrial (M2) zone | |
| | | and remainder to the Country | |
| | | Residential (R2K) zone. | |
| 2398 | August 21, 2014 | Text amendment to provide | To provide clarity on the |
| 4600 40 74404 2200 | | definitions and general | definition and regulations |
| 4600-10-Z1404-2398- 1675-MMPR | | regulations for licensed medical marihuana production | for licensed medical marihuana. |
| 10/3-IVIIVIPK | | and research facilities in | mamuana. |
| | | Agricultural and Industrial | |
| | | zones. | |
| 2452 | June 18, 2015 | Re-designate a 1 ha portion of | To enable the development |
| | | lands legally described as Lot 3 | of a senior's housing |
| 4600-20-Z1501K- | | DL 7700 KD Plan NEP14190 | project on lands owned by |
| 02478.300 | | (PID 010-107-738) from Heavy | the RDCK. |
| | | Industrial (M3) to Institutional | |

| Bylaw No. File No. | Adopted | Amendment | Purpose |
|---|----------------------|---|---|
| | | (I) and the remainder to Agriculture 3K (AG3K) | |
| 2431 5110-20-Z1418- Bylaw2431_Amend1675 | March 17, 2016 | General housekeeping amendment to correct typographical, formatting and cross-referencing errors; remove references to repealed Legislation and Bylaws; remove references specific to Electoral Areas 'A', 'B' and 'C'; provide for consistent definitions and terminology; and to include various explanatory notes to provide better clarity on matters contained within the Bylaw. | To ensure Bylaw 1675 remains current and consistent throughout. |
| 2485 4200-20-Z1504F- 07783.350 | April 21, 2016 | Re-designate portion of Lot 1 DL 4780 & 6593 KD Plan NEP91158 (PID 028-285-654) from High Density Residential F (R6F) to Suburban Residential F (R1F) and text amendments to the R6F zone to allow servicing options | To allow for on-site servicing for a proposed two lot subdivision |
| 2503 4200-20-Z1601J-08434.000 | June 16, 2016 | Re-designate DL7164 KD Exc (1) Parts Included in RW Plans RW 12 and RW 8744 and (2) Parts Inc. in Plans 5647, 5674, 5701, 6085, 6155, 7136, 8252, 8300, 9036, 10258 (PID 013- 381-652) from Quarry (Q) to Country Residential (R2) | To facilitate a residential subdivision proposal for lands no longer actively required for aggregate purposes |
| 2529 4200-20-Z1605J-07593.098 | November 17, 2016 | Re-designate Lot 69 Plan NEP795 District Lot 301A Kootenay Land District from Open Space (OS) to Rural Resource (R4) | To facilitate residential development |
| 2513 4200-20-Z1604J-07289.465 | November 17, 2016 | Re-designate a portion of Lot 91 District Lot 4598 Kootenay Land District Plan 4924 (PID 009-597-581) from Ootischenia Suburban Residential (R1A) to Light Industrial (M1) Site Specific | To facilitate the use of the property for a Contractors Yard and Storage of Heavy Equipment within an Enclosed Building |

| Bylaw No. File No. | Adopted | Amendment | Purpose |
|---|----------------------------------|---|---|
| 2547 4200-20-Z1607K- 02581.000 | March 16 th , 2017 | Re-designate a portion of Crown land adjoining Lot 2 KD Plan NEP64626 District Lot 7904 (PID 024-541-541) from Open Space (OS) to Medium Industrial (M2) | For the purposes of log storage and sorting. |
| 2553 4600-20-Z1608K- 01000.160 | May 18, 2017 | Re-designate Lot A District Lot 100 KD Plan NEP85242 (PID 027-284-263) from Tourist Commercial (C3) to Rural Residential (R3) | To enable cabins to be constructed and occupied for residential purposes |
| 2566 4600-20-2017-Z1702F- 08199.113 | December 14, 2017 | Re-designate Lot 13 District Lot 6300 Kootenay District Plan NEP21755 (PID 019-022-069) from Country Residential (R2) to Country Residential (R2) 'site specific' | To enable a second dwelling to be constructed on the parcel. |
| 2618 5110-20-Cannabis_Act | January 17, 2019 | Text Amendments for the purposes of implementing provisions under the Cannabis Act. | To enable retail sales, cultivation and processing of Cannabis in specified areas of the RDCK. |
| 2657 4600-20-2018-Z1807J- 01303.050 | March 21, 2019 | Re-designate Lot 14, Block 9, Plan NEP2933, District Lot 237, Kootenay Land District (PID: 008-384-835) from Institutional (I) to Suburban Residential (R1); Lot 8, Block 9, Plan NEP2933, District Lot 237, Kootenay Land District (PID: 008-384-827) from Institutional (I) to Suburban Residential (R1); Lot 1, Block 3, Plan NEP2933, District Lot 237, Kootenay Land District (PID: 008-384-801) from Institutional (I) to Suburban Residential K (R1K). | To facilitate residential development. |
| 2652 4600-20-Z1805I-07595.320 | June 20, 2019 | Re-designate Lot 1 District Lot 4598 Kootenay Land District Plan NEP5848 (PID 014-327- 929) from Heritage Commercial (C4) to Heritage Residential I (HR-I) | To allow for continued use of the subject property for residential purposes while reflecting heritage value of former Raspberry (Brillant) School House |

| Bylaw No. File No. | Adopted | Amendment | Purpose |
|--------------------------------------|-------------------------------------|---|--|
| | | Text Amendment by adding NEW zone Heritage Residential I (HR-I) | |
| 2675 4600-20-Z1903K- 01344.400 | July 18, 2019 | Re-designate Lot A and an Undivided 1/3 Share in Lot D, District Lot 397, Kootenay District, Plan NEP92982 (PID 029-352-118) from Rural Residential K (R3K) to Agriculture 4 K (AG4K) Text Amendment to AG4K zone to update ALR regulation names | To facilitate a Farm Use (winery) at the subject property. |
| 2654 4600-20-Z1806F- 03642.000 | July 18, 2019 | Re-designate District Lot 792 Kootenay Land District Except (1) Parcel A (Reference Plan 36390I) and (2) Parcel B (See 162067I) (PID 016-375-343) from Country Residential (R2) to Multi-Family Residential – F (MFR-F) | To allow for continued use of a non-conforming property for multi-family residential use |
| 2668 4600-20-Z1809K- 03043.000 | July 18, 2019 | Re-designate a portion of Lot 1 District Lot 9156 Kootenay Land District Plan NEP6680 (PID 014-045-052) from Institutional (I) to Agriculture 2 (AG2). Text Amendment to identify reduction of minimum site areas. | To facilitate subdivision |
| 2690 4600-20-Z1908J-01303.166 | January 16 th , 2020 | Re-designate Lot 15, Block 9, Plan NEP2933, District Lot 237, Kootenay Land District (PID 008-384-843) from Institutional (I) to Suburban Residential (R1) | To enable residential use of the building. |
| 2680 Z1902K – RDCK Block Amendment | February 20 th , 2020 | Housekeeping text amendments throughout bylaw. Amend Schedule 'A' zoning map. | To align policies and regulations with existing legislation, provide for easier interpretation and enforcement, and ensure consistency throughout the bylaws. To rezone multiple properties in Electoral Area 'K'. Deleting heritage commercial (C4) Zone |

| Bylaw No. File No. | Adopted | Amendment | Purpose |
|---|-------------------------------------|---|--|
| 2575 4600-20-Z1704F- 06624.500 | March 19 th , 2020 | Re-designate Lot 1 Plan NEP13311 DL 3690 KLD (PID: 010-630-376) from Country Residential (R2) to High Density Residential (R6) | To bring an existing four- plex into compliance. |
| 2721 4600-20-Z2001J-09923.000 | January 21, 2021 | Re-designate DISTRICT LOT 11914 KOOTENAY LAND DISTRICT PARCEL A, EXCEPT PLAN NEP88933, (SEE DD1835351). from Rural Residential (R3) to Country Residential (R2). | To facilitate subdivision. |
| 2733 Z2006K-01885.000-DHRS- BA000043 | February 17 th , 2021 | Re-designate that part of the property legally described as District Lot 8186 Kootenay Land District Except Plan Exp PL 85896I (PID: 005-517-966) from Resort Commercial (C6) to Resort Commercial 2 (C7) | To define Small Scale Water Extraction and Sales and to add it as a permitted accessory use. |
| Z2005I-05781.000- Tarrys_Community_Hall- BA000042 | June 17, 2021 | To add 'Day Care Facility' as a permitted use on the properties legally described as THAT PART OF LOT 1 DISTRICT LOT 1239 KOOTENAY DISTRICT PLAN 857 SHOWN OUTLINED RED ON EXPLANATORY PLAN 35476I WHICH LIE BETWEEN THE EAST BOUNDARY OF THE EASTERLY GOVERNMENT ROAD SHOWN ON PLAN 857 AND THE WESTERLY BOUNDARY OF THE CANADIAN PACIFIC RAILWAY AS SHOWN ON PLAN 638D (PID 016-064-674) And THAT PART OF LOT 2 DISTRICT LOT 1239 KOOTENAY DISTRICT PLAN 857 SHOWN OUTLINED RED ON EXPLANATORY PLAN 35476I WHICH LIE BETWEEN THE EAST BOUNDARY OF THE EASTERLY GOVERNMENT ROAD SHOWN ON PLAN 857 AND THE WESTERLY BOUNDARY OF THE | To add Day Care Facility as a permitted use in the Tarrys Community Hall. |

| Bylaw No. File No. | Adopted | Amendment | Purpose |
|---|------------------------------|--|--|
| | | CANADIAN PACIFIC RAILWAY AS SHOWN ON PLAN 638D (PID 016-064-682) | |
| 2763 Z2008J-07588.500-Seville- BA000045 | June 17 th , 2021 | To re-designate the property legally described as Parcel A (See 152701I), Lot 7, District Lot 4598, Kootenay District Plan 795, Except Part Included In Plan 8041 (PID 016-027-400) from Country Residential (R2) to Suburban Residential (R1) | To facilitate a second dwelling and subdivision. |
| 2774 Z1913F-02508.000-Maglio- BA000037 | June 17, 2021 | To re-designate the property legally described as Lot 5 District Lot 393 Kootenay District Plan 1508 Except Plan NEP64487 (PID 006-502-377) from Country Residence (R2) to Suburban Residential F (R1F) | To facilitate construction of a two-family dwelling. |
| 2775 Z2007F-10121.000- McCormick-BA000044 | July 15, 2021 | To re-designate the property legally described as District Lot 12803 Kootenay District (PID 009-608-371) from Rural Residential (R3) to Agriculture 4 (AG4) | To enable Micro- Cultivation, Cannabis and Micro-Processing, Cannabis as a principal use. |
| 2795 Z2105F-03616.100- 451283_BC_LTD-BA000051 | December 9, 2021 | To re-designate the property legally described as Lot 1 District Lot 790 Kootenay District Plan NEP21799 (PID 019-052-901) from Tourist Commercial (C3) to Tourist Commercial (C3) site specific | To permit conversion of an existing structure from a restaurant to a miniwarehouse/storage use. |
| 2757 5110-20-Accessory Buildings and TUP's | March 17, 2022 | Multiple Text Amendments | Text amendments to amend parks (s. 5, 610.1, 4600), Shipping Containers (s. 610A.1), fence heights (s. 701.12, 801.12, 901.12, 2501.11, 2601.8), remove ability to construct small accessory building before principal use (s. 1101.8, 1201.7, 1501.7, 1601.7, 1701.6, 1801.8) and housekeeping. |

| Bylaw No. File No. | Adopted | Amendment | Purpose |
|--|----------------------|--|---|
| 2788 Z2009J-07670.040-Haines- BA000046 | October 13, 2022 | To re-designate the property legally described as Lot 4 District Lot 4599 Kootenay District Plan 842 Except Plan 8895 (PID 014-035-651) from Rural Residential (R3) to Country Residential (R2) | To facilitate construction of three single detached dwellings. |
| 2860 Z2206J-09921.020- Tassone-BA000060 | April 20, 2023 | To change the Zoning Designation of Lot 1, District Lot 11912, Kootenay District, Plan EPP82210 (PID 030-542- 189) from Rural Residential (R3) to Country Residential K (R2K) and to and also reducing the minimum site area from 1 hectare to 0.79 hectare for this lot only. | To facilitate a secondary suite in an accessory building on the subject property only. |
| 2868 Z2209J-07289.338- Horkoff-BA000064 | May 18, 2023 | Added a definition of "Secondary Suite" in Division 5. Added "Secondary Suite" regulations to Division 6. Added a permitted use of "Secondary Suite" on Lot 2 District Lot 4598 Kootenay Land District EPP75763 (PID 030-260-191) only. | To facilitate a secondary suite on the subject property only. |
| 2853 10/5200/20/AG Agricultural Policy Review – Phase 2 2019 | July 20, 2023 | Multiple text amendments | RDCK Agriculture Policy Review Project |
| 2872 Z2210J-07731.030-Pejski- BA000065 | February 15, 2024 | Re-designate LOT 3 DISTRICT LOTS 4599 AND 14972 KOOTENAY DISTRICT PLAN 11552 (PID 012-727-253) from Rural Residential (R3) to Rural Residential (R3) 'site specific'. | To permit a Kennel as an accessory use subject to a maximum of 9 dogs and the kennel structure being a minimum of 7.5 metres from interior lot lines. |
| 2802 Z2106J-07695.170- Sonntag-BA000052 | June 13, 2024 | Change the Zoning Designation of LOT 1 PLAN NEP79219 DISTRICT LOT 4599 KOOTENAY LAND DISTRICT MANUFACTURED HOME REG. # 12974 (026-447-185) from Rural Residential (R3) to Country Residential (R2) | To authorize a second dwelling on the subject property only. |

| Bylaw No. File No. | Adopted | Amendment | Purpose |
|-----------------------|---------------|---|--|
| 2958 | July 18, 2024 | Multiple Text Amendments to Interpretation, General Use | Small Scale Multi Unit Housing updates required |
| 5110-20-Provincial | | Regulations and multiple | by Bill 44 Housing Statutes |
| Housing Changes | | zones. | (Residential Development) |
| | | | Amendment Act |
| 2965 | July 18, 2024 | Change the Zoning Designation | To permit a daycare. |
| Z2402J-01555.100- | | of LOT A DISTRICT LOT 301A | |
| Whitehead-BA000079 | | KOOTENAY DISTRICT | |
| | | PLAN 9317 {PIO: 013-130-871} | |
| | | from Suburban Residential (RI) | |
| | | to Institutional (I) Site Specific | |

November 18, 2024

MAPPING SCHEDULES are available on the RDCK's <u>WebMap</u>, please refer to the <u>tutorial</u> on the WebMap site for instructions on how to view the mapping. Printable copies are available by contacting the RDCK GIS department.

REGIONAL DISTRICT OF CENTRAL KOOTENAY ZONING BYLAW No. 1675, 2004

Table of Contents

| | | PAGE |
|--------------|---|------|
| DIVISION 1 | <u>TITLE</u> | 24 |
| DIVISION 2 | APPLICATION | 24 |
| DIVISION 3 | TRANSITION | |
| DIVISION 4 | AUTHORITY AND REQUIREMENTS OF THE LEGISLATION | |
| LUDISDICTION | OF LOCAL GOVERNMENT | |
| | PROCEDURE | |
| | TON | |
| | | |
| | PFFENCE | |
| | ASURE | |
| | | |
| | | |
| | APPROVAL AND ADOPTION | |
| DIVISION 5 | INTERPRETATION | 28 |
| | GENERAL REGULATIONS | |
| | | |
| | RMING USES AND SITING "GRANDFATHERING" | |
| | AREA | |
| | F MINIMUM LOT AREAS | |
| | Servicing Requirements | |
| | UIREMENTSUIREMENTS | |
| | EPTIONS | |
| | BUSINESSES | |
| | OURIST ACCOMMODATION | |
| | OURIST ACCOMMODATION | |
| | TED IN ALL ZONES | |
| | NTAINERS | |
| | N VEHICLES | |
| | ce Requirements | |
| | OADING FACILITIES | |
| | ARM ANIMALS | |
| | D DEVELOPMENT | |
| | red Home Parks | |
| | AL LAND COMMISSION | |
| | VITIES | |
| | | |

| Zone Design | ATIONS | 56 |
|--------------------|---|------------|
| ZONE BOUND | ARIES | 57 |
| | REQUIREMENTS - APPLICABILITY | |
| | GULATIONS FOR LANDSCAPING | |
| | IT PERMIT VARIANCES | |
| | DWELLING UNITS | |
| <u>DIVISION 7</u> | SUBURBAN RESIDENTIAL (R1) | <u> 61</u> |
| | SES | |
| DEVELOPMEN | IT REGULATIONS | 61 |
| DIVISION 8 | OOTISCHENIA SUBURBAN RESIDENTIAL (R1A) | 63 |
| Permitted U | SES | 63 |
| DEVELOPMEN | IT REGULATIONS | 63 |
| DIVISION 9 | SUBURBAN RESIDENTIAL F (R1F) | 65 |
| Permitted U | SES | 65 |
| DEVELOPMEN | IT REGULATIONS | 65 |
| DIVISION 10 | SUBURBAN RESIDENTIAL K (R1K) | 67 |
| PERMITTED U | ISES | 67 |
| DEVELOPMEN | IT REGULATIONS | 67 |
| DIVISION 11 | COUNTRY RESIDENTIAL (R2) | 69 |
| PERMITTED U | SES | 69 |
| DEVELOPMEN | IT REGULATIONS | 69 |
| DIVISION 12 | COUNTRY RESIDENTIAL I (R2I) | 71 |
| PERMITTED U | SES | 71 |
| DEVELOPMEN | IT REGULATIONS | 71 |
| DIVISION 13 | COUNTRY RESIDENTIAL K (R2K) | 72 |
| | SES | |
| _ | IT REGULATIONS | |
| TEMPORARY (| GUEST ACCOMMODATION | 73 |
| DIVISION 14 | COUNTRY RESIDENTIAL SA (R2SA - SOUTH ARROW) | 74 |
| Permitted U | SES | 74 |
| | IT REGULATIONS | |
| TEMPORARY (| Guest Accommodation | 75 |
| DIVISION 15 | RURAL RESIDENTIAL (R3) | 7 <u>6</u> |
| PERMITTED U | SES | 76 |
| Developmen | IT REGULATIONS | 76 |
| DIVISION 16 | RURAL RESIDENTIAL I (R3I) | 7 <u>8</u> |
| DEDMITTED I | | 78 |

| DEVELOPMENT | Regulations | 78 |
|------------------------------|-------------------------------------|------------|
| DIVISION 17 | RURAL RESIDENTIAL K (R3K) | 80 |
| DEVELOPMENT SMALL SCALE \ | REGULATIONS | 80 81 |
| | UEST ACCOMMODATION | |
| | RURAL RESOURCE (R4) | |
| | REGULATIONS | |
| DIVISION 19 | RURAL RESOURCE K (R4K) | 85 |
| | SES | |
| | Regulations | |
| TEMPORARY G | UEST ACCOMMODATION | 86 |
| DIVISION 20 | RURAL RESOURCE (R4SA – SOUTH ARROW) | <u> 88</u> |
| | ES | |
| | REGULATIONS | |
| | MANUFACTURED HOME PARK (R5) | |
| | SES | |
| | REGULATIONS | |
| | MULTI-UNIT RESIDENTIAL (R6) | |
| | SES | |
| | REGULATIONS | |
| DIVISION 23 | HIGH DENSITY RESIDENTIAL (R6F) | 9 <u>3</u> |
| PERMITTED US | ES | 93 |
| DEVELOPMENT | Regulations | 93 |
| DIVISION 24 | MULTI-UNIT RESIDENTIAL - F (MFR-F) | 94 |
| | SES | |
| DEVELOPMENT | REGULATIONS | 94 |
| | SEASONAL RESIDENTIAL (R7) | |
| | REGULATIONS | |
| DIVISION 26 | HERITAGE RESIDENTIAL – I (HR-I) | 9 <u>8</u> |
| PERMITTED US | SES | 98 |
| DIVISION 27 | AGRICULTURE 1 (AG1) | 99 |
| DIVISION 28 | AGRICULTURE 2 (AG2) | 102 |

| DIVISION 29 | AGRICULTURE 3 (AG3) | 105 |
|--------------------|---|------------|
| DIVISION 32 | NEIGHBOURHOOD COMMERCIAL (C1) | 108 |
| PERMITTED US | ES | 108 |
| DEVELOPMENT | Regulations | 108 |
| DIVISION 33 | GENERAL COMMERCIAL (C2) | 110 |
| PERMITTED US | ES | 110 |
| DEVELOPMENT | Regulations | 110 |
| DIVISION 34 | TOURIST COMMERCIAL (C3) | <u>112</u> |
| PERMITTED US | SES | 112 |
| DEVELOPMENT | REGULATIONS | 112 |
| DIVISION 36 | SMALL SCALE TOURISM ACCOMMODATION (C5) | <u>114</u> |
| | ES | |
| DEVELOPMENT | REGULATIONS | 114 |
| DIVISION 37 | SMALL SCALE TOURISM ACCOMMODATION K (C5K) | <u>116</u> |
| | ES | |
| DEVELOPMENT | REGULATIONS | 116 |
| DIVISION 38 | RESORT COMMERCIAL (C6) | <u>118</u> |
| | ES | |
| DEVELOPMENT | REGULATIONS | 118 |
| DIVISION 39 | RESORT COMMERCIAL 2 (C7) | <u>120</u> |
| | ES | |
| | REGULATIONS | |
| DIVISION 40 | LIGHT INDUSTRIAL (M1) | <u>122</u> |
| | ES | |
| | REGULATIONS | |
| | MEDIUM INDUSTRIAL (M2) | |
| | ES | |
| | REGULATIONS | |
| | HEAVY INDUSTRIAL (M3) | |
| | ES | _ |
| | Regulations | |
| _ | INDUSTRIAL - LOGGING (M4) | _ |
| | ES | _ |
| | REGULATIONS | |
| DIVISION 44 | INDUSTRIAL - RAILWAY (M5) | 127 |

| | ES | |
|--------------|---------------------------------|-------------|
| | INDUSTRIAL - AIRPORT (M6) | |
| Permitted Us | ES | 128 |
| DIVISION 46 | INSTITUTIONAL (I) | 129 |
| | es | |
| DIVISION 47 | PARK AND RECREATION (PR) | 131 |
| | ES | |
| DIVISION 48 | SPECIAL RECREATION 1 (PR1) | 132 |
| | ES | |
| DIVISION 49 | OPEN SPACE (OS) | 133 |
| | es Regulations | |
| DIVISION 50 | QUARRY (Q) | 134 |
| | es | |
| DIVISION 51 | ENVIRONMENTAL RESERVE (ER) | 135 |
| | es | |
| DIVISION 52 | FOREST RESOURCE (FR) | <u> 136</u> |
| | ES | |
| DIVISION 53 | COMPREHENSIVE DEVELOPMENT (CD1) | 137 |
| | es | _ |
| DIVISION 54 | COMPREHENSIVE DEVELOPMENT (CD2) | 138 |
| | ES REGULATIONS | |

REGIONAL DISTRICT OF CENTRAL KOOTENAY ZONING BYLAW No. 1675, 2004

The BOARD of the Regional District of Central Kootenay in open meeting assembled ENACTS as follows:

DIVISION 1 TITLE

This Bylaw may be cited for all purposes as the Regional District of Central Kootenay Zoning Bylaw No. 1675, 2004.

DIVISION 2 APPLICATION

- The Regional District of Central Kootenay Zoning Bylaw No. 1675, 2004 applies to the following areas of the Regional District:
 - 1 All of Electoral Area F; Electoral Area I; Electoral Area J Lower Arrow/Columbia; and Electoral Area K –The Arrow Lakes, as identified on Schedule 'A' Zoning Map.
- The provisions of this Bylaw include:
 - 1 Schedule 'A' Zoning Map.
 - 2 The boundaries of the zones listed in this Bylaw, together with any explanatory legends, notations and reference in respect thereof, are delineated and described on the "Zoning Map" noted which consists of a computer record compiled by means of geographic information software. The "Zoning Map" is kept in the office of the Secretary and in the Planning Department at the Regional District office. The Schedules form part of this Bylaw. A generalized diagrammatic representation of the Zoning Map is annexed to this Bylaw as Schedule 'A'. In the event of a conflict or inconsistency between Schedule 'A' and the Zoning Map, and in the event that the Zoning Map shows and provides more information than Schedules, then in all such cases the Zoning Map shall prevail.
- The attached schedules form part of this Bylaw and constitute the Regional District of Central Kootenay Zoning Bylaw No. 1675, 2004 pursuant to Part 14 of the *Local Government Act* of British Columbia.

DIVISION 3 TRANSITION

- The Regional District of Central Kootenay Creston Valley Land Use Bylaw No. 795, 1989, is hereby repealed.
- The Regional District of Central Kootenay Kootenay-Columbia Rivers Zoning Bylaw No. 1373, 2000, is hereby repealed.

- The Zoning portion of Regional District of Central Kootenay Electoral Area K The Arrow Lakes Rural Land Use Bylaw No. 1248, 1997 is hereby repealed.
- The Zoning portion of Regional District of Central Kootenay Electoral Area F Rural Land Use Bylaw No. 951, 1992 is hereby repealed

DIVISION 4 AUTHORITY AND REQUIREMENTS OF THE LEGISLATION

Jurisdiction of Local Government

- 400 Jurisdiction of the Local Government
 - 1 Section 479 of the *Local Government Act* lists the elements that may be addressed in a zoning bylaw.
 - 2 Section 525 of the *Local Government Act* allows the Regional District to require owners or occupiers of land, buildings or structures to provide off-street parking and loading spaces.
 - 3 Section 526 of the *Local Government Act* allows the Regional District to regulate the number, size, type, form, appearance and location of any signs.
 - 4 Section 527 of the *Local Government Act* allows the Regional District Board to set standards for and to regulate the provision of screening and landscaping to mask and separate uses.
 - 5 Section 514(4) of the *Local Government Act* allows the Regional District to establish the minimum parcel size to allow subdivision to provide a residence for a relative.

Amendment Procedure

401

- 1 The Zoning Bylaw may be amended by the Board of the Regional District on its own initiative or in response to an application for amendment.
- 2 Amendments to this bylaw may be made pursuant to all applicable requirements of the Local Government Act and any applicable Regional District of Central Kootenay Planning Procedures Bylaw.

Administration

402

1 The Bylaw Enforcement Officer and such other persons appointed by the Board of the Regional District of Central Kootenay is hereby authorized to administer and enforce this Bylaw and to enter, at all reasonable times, on any property to inspect and determine whether all regulations, prohibitions, and requirements of this Bylaw are being met.

Violation

403

- 1 Any person who:
 - Violates any of the provisions of this Bylaw commits an offence;
 - Causes or permits any act or thing to be done in contravention or violation of any of the provisions of this Bylaw;
 - Neglects or omits to do anything required under this Bylaw;
 - Carries out, causes, or permits to be carried out any use, construction or subdivision in a manner prohibited by or contrary to any of the provisions of this Bylaw;
 - Fails to comply with an order, direction or notice given under this Bylaw; or
 - Prevents or obstructs or attempts to prevent or obstruct the authorized entry of a bylaw enforcement officer onto property;

will be guilty, upon summary conviction, of an offence under this Bylaw.

Penalty & Offence

404

- Any person who violates bylaw provisions may, on summary conviction, be liable to a minimum penalty of not less then two hundred dollars (\$200.00), plus the cost of prosecution, pursuant to the Offence Act of British Columbia.
- 2 Penalties will double upon the third and subsequent offences.
- 3 The penalties imposed under this section are a supplement and not a substitute for any other remedy to an infraction of this bylaw.
- 4 Penalties are subject to the conditions of any applicable RDCK Municipal Ticketing Information Bylaw and RDCK Bylaw Enforcement Notice and Dispute Adjudication System Bylaw as amended or replaced from time to time.
- Each day's continuance of an offence under this bylaw constitutes a new and distinct offence.

Units of Measure

405 All units of measure contained within this bylaw are metric standards.

Severability

406

If any portion of this bylaw is held to be invalid by a court of competent jurisdiction, the validity of the remaining portions of this bylaw shall not be affected.

Appeals

407

- An appeal for a minor variance may be available to the Board of Variance in accordance with Section 540 of the *Local Government Act*.
- 2 A Development Variance permit may be issued by the Board subject to Section 498 of the *Local Government Act*.

READINGS, APPROVAL AND ADOPTION

READ A FIRST TIME this 21st day of August, 2004.

READ A SECOND TIME this 21st day of August, 2004.

WHEREAS A PUBLIC HEARING was held on the 29th day of September, 2004.

READ A THIRD TIME this 23rd day of October, 2004.

APPROVED under Section 57 of the Highways Act this 16th day of November, 2004.

"P. Best"

District Development Technician

Ministry of Transportation

RECONSIDERED AND ADOPTED this 20th day of November, 2004.

"Hans Cunningham", RDCK Board Chair "Carol McGowan", Secretary

DIVISION 5 INTERPRETATION

In this bylaw, unless the context otherwise requires:

ACCESSORY means a use or structure naturally and normally incidental, subordinate and devoted to the principal use or structure and located on the same lot or site;

ACCESSORY BUILDING OR STRUCTURE means a detached building or structure located on the same parcel as the principal building, the use of which is subordinate, customarily incidental, and exclusively devoted to that of the principal building. Accessory buildings or structures may not contain a dwelling unit;

ACCESSORY DWELLING UNIT means a building, or part of a building containing only one dwelling unit that is secondary to a principal dwelling located on the same property;

ACCESSORY TOURIST ACCOMMODATION means accessory bed and breakfast operations or camping facilities providing temporary accommodation of the travelling public;

AGRICULTURE means the use of land, buildings or structures for a farm operation;

ALLUVIAL FAN means an alluvial deposit of a stream where it issues from a steep mountain valley or gorge upon a plain or at the junction of a tributary stream with the main stream or other water body;

ANIMAL PHYSICAL REHABILITATION FACILITY means a facility for the care, examination and treatment of sick, ailing, infirm, injured or post-operative pets, and may include accessory short term accommodation of pets, pet grooming and pet clinics, but does not include animal breeding and boarding, or animal shelters.

BED AND BREAKFAST means an accessory use located wholly within single detached housing that provides temporary lodging for tourists and visitors;

BOARD means the Board of the Regional District of Central Kootenay;

BUILDING means any structure used or intended for supporting or sheltering any use or occupancy, and includes a manufactured home; but does not include a recreational vehicle, tent or park model recreational unit;

BUFFER AREA means a landscaped area intended to separate one use from another;

BYLAW ENFORCEMENT OFFICER means a Bylaw Enforcement Officer of the Regional District of Central Kootenay;

CABIN means one (1) self contained or non-self contained structure no larger than 100 square metres intended for the purposes of temporary or seasonal residential purposes or temporary lodging for tourists and visitors;

CAMPGROUND means a site used or intended to be used for temporary accommodation of persons in recreational vehicles or tents for less than 30 consecutive days, but excludes a manufactured home park (as defined by this Bylaw); campgrounds may offer central washrooms or full or partial hook-ups, in addition to common amenity areas and facilities; such as a sani-dump, showers, laundry facilities, playgrounds, picnic and day use areas, recreational

trails, swimming pools, recreational facilities, marinas, boat launches, convenience stores or other similar uses;

CANNABIS means cannabis as defined in the *Cannabis Act* (Canada);

CANNABIS RETAIL STORES means the premises specified in a *retail cannabis license* where the retail sale of cannabis is authorized;

CARETAKER SUITE means a dwelling unit within a building or portion of a building used to provide on-site accommodation by the employer for persons employed on the property, a residence for the site caretaker, operator of a commercial establishment, or on-duty security personnel. No more than one caretaker suite is permitted on a site;

CHURCH means an assembly building used for religious worship, which is maintained and controlled by a religious body organized to sustain public worship;

COMMERCIAL BACK COUNTRY RECREATION means remote facilities for the purpose providing accommodation for backcountry recreation activities such as hiking, skiing, biking, kayaking and similar activities;

COMMUNITY CARE FACILITY means any facility licensed by the Provincial government as a community care facility or social care facility or like establishments not licensed by the Province;

COMMUNITY HALL means a building or part of a building designed for, or intended to be used by the public for such purposes as civic meetings, educational meeting, political meetings, recreational activities or social activities and may include banquet facilities;

COMMUNITY RECREATION CENTRE means a building or part of a building designed for, or intended to be used by the public for such purposes including recreational activities, leisure activities, social activities and community meetings and may include swimming pools, playgrounds, tennis courts, gymnasiums, meeting rooms or other similar communal recreational assets:

COMMUNITY WASTEWATER SYSTEM means a system owned and operated by the Regional District, Strata Corporation, Utility or Corporation (private or public) for the collection, treatment and disposal of sanitary waste, which serves two (2) or more lots and is operated under the *Public Health Act* or the *Environmental Management Act*;

COMMUNITY WATER SYSTEM means a system of waterworks approved under the *Drinking Water Protection Act*, which is owned, operated, and maintained by the Regional District, and Improvement District or Utility operating under the jurisdiction of the Province;

CONVENIENCE STORE means a retail sales outlet which sells or offers for sale foodstuffs, periodicals, sundries, fresh fruit and vegetables, hygienic or cosmetic goods, or plants;

CONVENTION FACILITIES means a building or structure, or a group of buildings or structures, designed to host conventions, exhibitions, markets, festivals, meetings, seminars, shows and similar activities.

CURIO-SHOP means a retail sales outlet which sells or offers for sale antiques, collector items, art, bric-a-brac or objects of curiosity;

DAY CARE FACILITY means a building Provincially licensed as a community care facility in which care, supervision or any form of educational or social training not provided under the School Act is provided for any portion of the day to three or more children under six years of age not forming part of the operator's household;

DENSITY means the number of dwelling, visitor or resort accommodation units on a site expressed as a maximum number of units per lot, or alternatively as the site area required per unit;

DUPLEX HOUSING means a building designed exclusively to accommodate two households living independently in separate dwelling units above, below or beside each other. This type of development is designed and constructed as two dwelling units at initial construction;

DWELLING UNIT means one or more rooms with self-contained kitchen, living, sleeping and sanitary facilities, used or intended to be used as a residence for no more than one household;

EDUCATIONAL FACILITIES means a building(s) including residences, structures and grounds associated with the operation of a school, college, university or training centre;

EXTERIOR SIDE LOT LINE means the lot line or lines not being the front or rear lot line, common to the lot and a street;

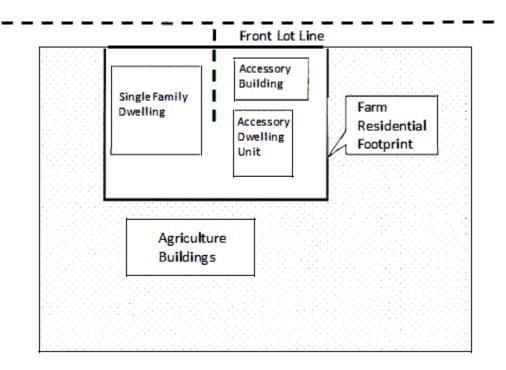
FARM ANIMALS means any domesticated animal normally raised for food, milk or as a beast of burden and without limiting the generality of the foregoing, includes: horses, cattle, sheep, goats, swine, fur-bearing animals, poultry, rabbits and bees;

FARM BUSINESS means a business in which one (1) or more farm operations are conducted, and includes a farm education or farm research institution to the extent that the institution conducts one or more farm operations;

FARM OPERATION means an activity in carrying out a farm business as defined in the *Farm Practices Protection (Right to Farm) Act.*

FARM PRODUCT means a commodity that is produced from a farm operation;

FARM RESIDENTIAL FOOTPRINT means the portion of a lot that includes dwelling units and accessory residential buildings, structures or improvements such as detached garages or carports, driveways to residences, seasonal campsites, decorative landscaping, residential-related workshop, toll and storage sheds, artificial ponds not serving farm drainage, irrigation needs or aquaculture use and residential-related recreation areas such as swimming pools and tennis courts;



FARMER'S MARKET means a market whose vendors either make, bake or grow the products they produce, where farmer's and/or their families display and sell locally grown or processed foods with only a limited number of non-food crafts and no imported products;

FARMWORKER HOUSING, TEMPORARY means a camping operation in tents or recreational vehicles that is accessory to a farm business and is used for providing temporary accommodation to a farmworker(s) as necessary for the agricultural labour needs of a farm business and must include washing and bathing facilities;

FOOD PROCESSING means an establishment in which food is processed or otherwise prepared for human consumption, but not consumed on the premises;

FRONT LOT LINE means the lot line common to the lot and an abutting street, or where there is more than one (1) lot line common to abutting streets, the shortest of these lines shall be considered as the front lot line; or in the case of a lot abutting two (2) parallel or approximately parallel streets, the lot lines abutting these two (2) streets shall be considered as front lot lines;

GAME means game as defined in the *Game Farm Act* that is being raised for a farm operation under licence issued pursuant to that Act;

GOLF COURSE means a public or private area operated for the purpose of playing golf and may include, but is not limited to, golf courses, club houses, and accessory driving ranges;

GOVERNMENT OFFICES means an office where government employees work;

GROSS FLOOR AREA (G.F.A) means the sum of the horizontal areas of each storey of the building measured from the exterior faces of the exterior walls. The gross floor area measurement is exclusive of areas of crawl spaces, unfinished attics, attached garages, carports, and unenclosed porches, balconies and terraces;

GROSS LEASABLE AREA (G.L.A) means the total floor area designed for tenant occupancy and exclusive use, including any basements, mezzanines or upper floors, expressed in square metres and measured from the centreline of joint partitions and from outside wall faces;

GROUP CARE FACILITIES means a type of facility, which provides a living environment for up to eight persons under care who operate as the functional equivalent of a household; including such supervision and care by supportive staff as may be necessary to meet the physical, emotional, and social needs of the residents;

GUEST for the purposes of the R2K, R2SA, R3K, R4K and R4SA zones means a family member or others occupying a cabin or recreation vehicles at the invitation of the owner.

HEIGHT means the vertical distance measured from the average finished ground level at the perimeter of a building or structure to the highest point of the structure;

HIGHWAY means a street, road, bridge, viaduct and any other way open to the use of the public, but does not include a private right-of-way on private property;

HOME BASED BUSINESS means any home craft, professional practice, or other means of livelihood which is carried on within a dwelling unit or accessory building or structure by a permanent resident of the dwelling unit;

HORTICULTURE means growing of fruits, vegetable, flowers or ornamental plants for resale with or without greenhouses;

HOTEL means a building or buildings containing housekeeping and/or sleeping units each with separate entrances from a common hallway and designed to provide temporary accommodation for the travelling public;

HOUSEHOLD means:

- a) a person; or
- b) two or more persons related by blood, marriage, or adoption; or associated through foster care, all living together in one dwelling unit as a single household using a common kitchen; or
- a group of not more than five persons, including boarders, who are not related by blood, marriage, or adoption, or associated through foster care, all living together in one dwelling unit as a single household using a common kitchen; or
- d) a combination of (b) and (c), provided that the combined total does not include more than 3 persons unrelated by blood, marriage or adoption or associated through foster care; all living together in one dwelling unit as a single household using a common kitchen;

in addition, a household may also include up to one housekeeper or nanny;

HOUSEKEEPING UNIT means a room with a kitchen used for the temporary accommodation of travellers;

INTERIOR SIDE LOT LINE means the lot line or lines, not being the front or rear lot line, common to more than one lot;

INTERPRETIVE FACILITIES means a building or structure or group of buildings or structures that provides interpretation of a place of interest through a variety of media, such as displays and exhibitions of material, and, may include facilities such as trails;

JUNK YARD means the collection or accumulation of rubbish, garbage, bottles, broken glass or other discarded materials or unwholesome materials or ashes on real property, except where the owner of the real property holds a valid permit respecting those items under the *Waste Management Act*; or the outside storage or accumulation on real property of any building material, whether new or used, where there is no apparent or real construction occurring on the real property for which the materials are required; or the outside storage or accumulation on real property of any goods or merchandise which is offered or intended to be offered for sale, unless that real property is used solely for the wholesale or retail sale of those goods or merchandise;

KENNEL means a building, structure, compound, group of pens or cages or property where four (4) or more adult dogs (dogs aged six (6) months and older) are, or are intended to be trained, cared for, bred, boarded or kept either for commercial, hobby or not-for-profit purposes; and where dogs bred on the same property and pet supplies may be made available for auxiliary sale.

KITCHEN means facilities intended to be used for the preparation or cooking of food, and includes any room or portion of a room containing cooking appliances including, without limitation, stoves or ovens. Plumbing, wiring or provision for a stove or oven constitutes the existence of such appliances;

LANDSCAPE SCREEN means a continuous fence, wall, compact evergreen hedge or combination thereof that screens the property that it encloses and is broken only by access drives, walks and lanes;

LAUNDROMAT means an establishment with self-service operated washing and drying machines intended for public use;

LIVESTOCK means cattle, horses, swine, farmed game, mules, asses, musk oxen, llamas, alpacas, ostriches, rheas and emus;

LODGE means an establishment for the use of tourists consisting of three or more attached or detached sleeping units and includes recreational facilities;

LOT has the same meaning as parcel under the *Local Government Act*, and means any lot, block or other area in which land is held or into which it is subdivided, but does not include a highway;

MANUFACTURED HOME means any structure, whether ordinarily equipped with wheels or not, that is designed, constructed, or manufactured to be moved from one place to another by being towed or carried, and to provide a dwelling or premises, and which conforms to the requirements of the British Columbia Building Code and manufactured to and compliant with the Canadian Standards Association (CSA) Z-240 MH and CSA A277 MH series of standards;

MANUFACTURED HOME PARK means a manufactured home park as defined in any applicable Manufactured Home Park Bylaw currently in effect in the Regional District of Central Kootenay;

MARINA means the use of land or surface of water for the sale, servicing and/or rental of boats, marine engines, marine supplies, marine fuel, and docking facilities for the use of recreational boating vessels;

MICRO CULTIVATION, CANNABIS means the small scale growing of cannabis plants and harvesting material from those plants, and associated activities authorized under the *Cannabis Act* (Canada);

MICRO PROCESSING, CANNABIS means the small scale manufacturing, packaging and labelling of cannabis products destined for sale to customers and intra-industry sales of those products, including to provincially authorized distributors, as well as associated activities as authorized under the *Cannabis Act* (Canada);

MIXED USE DEVELOPMENT means the use of a building or buildings on a site involving more than one (1) permitted use as defined in the appropriate zone and incorporates residential use as being integral to the development;

MOTEL means a building or buildings containing housekeeping and/or sleeping units each with an exterior entrance and designed to provide temporary accommodation for the travelling public;

MULTI-UNIT HOUSING means a detached building, used exclusively for residential purposes, consisting of three or more dwelling units, either with private individual access or common access intended to be used as a residence by three or more households living independently of each other;

MUSEUM means an outdoor area, building, or group of buildings in which objects of historical, scientific, artistic, or cultural interest are stored and exhibited;

NURSERY, CANNABIS means the growing of cannabis plants to produce the starting material (seed and seedlings) and associated activities as authorized under the *Cannabis Act* (Canada);

OFFICE means a building or structure, or one or more rooms within a building or structure used to conduct the business of a professional, commercial, industrial or bureaucratic organisation;

OUTDOOR RECREATIONAL ACTIVITIES means development that provides facilities for use by the public at large for sports and active recreation conducted outdoors and may include Tourist Accommodation for remote locations;

PARK means land which is publicly owned or under the control of a government agency, or owned or managed by a community association or other registered non-profit association used for the outdoor recreation and enjoyment of the public including playgrounds, playing fields, trails, skate parks, allotment gardens, green space, buffers, ecological and archaeological conservation areas, nature and cultural interpretation areas, and similar land uses. It may include Buildings and Structures ancillary to the Park;

PARK MODEL TRAILER means a recreational vehicle under CSA Z241 standards designed as living quarters for seasonal recreation accommodation, which can be relocated on occasion, and must be connected to those utilities necessary for the operation of installed fixtures and appliances, and has a gross floor area, including lofts, not exceeding 50 square metres when in

the set up mode, and has a width no greater than 4.42 metres in the transit mode. A park model trailer shall not be considered a dwelling unit;

PERMANENT FOUNDATION means a foundation that irreversibly alters the land that it is constructed on and is physically difficult to remove once a structure is no longer required;

PERMITTED USE means the principal, permissible purpose for which land, buildings or structures may be used, and for the purposes of this Bylaw all uses not listed as permitted shall be deemed to be a prohibited use within the applicable zone;

PERSONAL SERVICE ESTABLISHMENT means uses that provide personal services to an individual which are related to the care and appearance of the body or the cleaning and repair of personal effects;

POULTRY means any domesticated birds kept for eggs, meat, feathers, hide or cosmetic or medicinal purposes and includes, but not limited to broilers, layers, turkeys, partridge species, pheasant species, quail, silkie and squab;

PRINCIPAL BUILDING means the main building on a lot in which the majority of the space is used for a permitted principal use or uses;

PRINCIPAL DWELLING means a principal dwelling unit that consists of a self-contained set of rooms located in a building; is used or intended for use as a residential premises, and contains kitchen and bathroom facilities that are intended to be exclusive to the unit; and is not an accessory dwelling unit, or any vehicle;

PRINCIPAL USE means the main purpose for which land, buildings or structures are ordinarily used;

PUB means development holding a Liquor Primary License where food and alcoholic beverages are offered for sale to the public, for consumption within the premises or off the site;

REAR LOT LINE means the lot line opposite to, and most distant from the front lot line, or, where the rear portion of the lot is bounded by intersecting side lot lines, the rear lot line shall be deemed to be the point of such intersection;

RECREATIONAL VEHICLE means a vehicle, either designed to be towed behind a motor vehicle or self propelled, and includes such vehicles commonly known as travel trailers, fifth wheels, campers, motor homes, or other similar vehicles designed to provide temporary accommodation for recreational, camping, or travel use;

REGIONAL DISTRICT means the Regional District of Central Kootenay;

RESORT means a building or group of buildings or an area, used by the travelling public for accommodation on a temporary and seasonal basis, and may include accessory retail, banquet, conference, sports and entertainment facilities;

RESOURCE BASED ACTIVITES means activities related to forest harvesting and management, natural resource extraction, natural resource processing, and resource based outdoor recreation;

RESOURCE PROCESSING means a use providing for the processing of primary mineral resources mined on-site, including preliminary grading, washing, and crushing of such materials, but excluding all other processing or manufacturing;

RESTAURANT means a permanent and fixed premises in which food is prepared, cooked and served to the public in exchange for money for service or to which the public have access for the purpose of purchasing prepared food for human consumption on the premises. These establishments may be holders of a Food Primary License;

RETAIL CANNABIS LICENSE means a license issued under the *Cannabis Control and Licensing Act of British Columbia*;

RETAIL STORES means a place of business in which merchandise is sold;

RETREAT CENTRE means a facility that includes overnight accommodation that primarily delivers spiritual and/or physical well-being programmes and includes church camps and similar uses;

SCREENING means a fence or landscaping or combination thereof that obstructs certain view of the property;

SECONDARY SUITE means an accessory dwelling unit that is located in and forms part of a principal dwelling;

SERVICE STATION means any building or land used for the retail sale of motor fuels and products and may include automobile diagnostic centres, the servicing and minor repairing of motor vehicles, the sale of automotive accessories, convenience store facilities and the sale of liquor

SETBACK means the measured distance from a specified property line and/or specified natural feature in which building is prohibited;

SHIPPING CONTAINER means a non-combustible, portable unit designed and fabricated for the storage or intermodal transporting of goods, and includes cargo containers, but specifically excludes dumpsters and recycling receptacles intended for waste collection;

SHORT TERM RENTAL means the use of a dwelling unit for temporary accommodation (periods less than 30 days) on a commercial basis;

SIGN means a free standing or projecting structure designed to be used for the purposes of displaying information including the advertising for a business on-site and includes a sign board;

SINGLE DETACHED HOUSING means a detached building containing only one dwelling unit, designed exclusively for occupancy by one household. Where a secondary suite is permitted, this use class may contain a secondary suite. This use includes manufactured homes;

SITE AREA means the area of a lot or part thereof sufficient to satisfy the provisions for each permitted use in this bylaw;

SITE COVERAGE means the area of a lot covered by structures, buildings, driveways, parking areas and outdoor storage;

SLEEPING UNIT means either a unit in a residential care facility or a room without a kitchen used for the temporary accommodation of travellers;

SMALL SCALE WATER EXTRACTION AND SALES means the extraction of no more than 106 cubic metres of water per day that is distributed within the Province of BC for the purpose of bulk sales.

STANDARD CULTIVATION, CANNABIS means the large scale growing of cannabis plants and harvesting material from those plants, as well as associated activities as authorized under the *Cannabis Act* (Canada);

STANDARD PROCESSING, CANNABIS means the large scale manufacturing, packaging and labelling of cannabis products destined for sale to customers and intra-industry sales of those products, including to provincially authorized distributors as authorized under the *Cannabis Act* (Canada);

STORAGE YARD means an area outside an enclosed building where construction materials and equipment, solid fuels, lumber and new building materials, monuments and stone products, public service and utility equipment or other new goods, materials, products, vehicles, equipment or machinery are stored, baled, piled, handled, sold or distributed;

STOREY means that portion of a building that is situated between the top of any floor and the top of the floor next above it, and if there is no floor above it, that portion between the top of such floor and the ceiling above it;

STRUCTURE means a construction or portion thereof of any kind, whether fixed to, supported by or sunk into land or water, but specifically excludes landscaping, fences, paving and retaining structures;

TOURIST ACCOMMODATION means a building or structure principally used to provide accommodation for the travelling public on a commercial basis, such as a Hotel, Motel, Lodge or other similar facilities.

UNATTENDED PUBLIC UTILITY BUILDING OR STRUCTURE means a building or structure containing unattended equipment necessary for the operation of community water, sewer or gas distribution systems, radio or television antennae, telecommunication relay stations, automatic telephone exchanges, navigational aids, electrical substations or generating stations, fire halls, or other similar facilities or utilities;

VETERINARY CLINIC means a use conducted for the care, treatment, and hospitalization of animals, birds and fish and may include grooming facilities and sales of accessory supplies, but does not include the keeping or boarding of healthy animals;

VEHICLE means any motor vehicle as defined under the Motor Vehicle Act;

WAREHOUSING means the use or intended use of land, buildings or structures for the purpose of receiving and storage of goods for compensation, and includes the storage of goods by a distributor or supplier who markets goods for retail sale at other locations, but excludes retail sales from the site;

WAREHOUSES, MINI means a building consisting of completely enclosed, individually controlled compartments available for public rent used for the storage of products, goods, Regional District of Central Kootenay Zoning Bylaw No. 1675, 2004 (Consolidated Version) Page 37 of 142

personal articles and vehicles. External storage of boats, trailers and recreational vehicles is permitted if area is landscaped and screened;

WOOD PRODUCT MANUFACTURING includes a sawmill, a planer mill, lumber remanufacturing, log storage yards, shake mills, particle board plants and hard board plants.

WRECKED VEHICLE means a vehicle that is dilapidated, physically wrecked or disabled so that it cannot be operated by its own mode of power; or a vehicle that is dilapidated or appears to be physically wrecked although it could be operated by its own mode of power, but is not displaying thereon a lawful current licence for its operation on a highway.

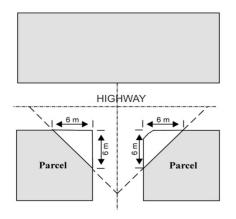
DIVISION 6 GENERAL REGULATIONS

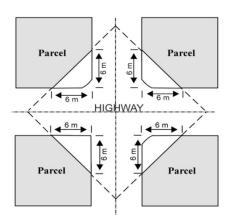
Non-Conforming Uses and Siting "Grandfathering"

Non-conforming uses and siting shall comply with all applicable requirements of Section 528 of the *Local Government Act*.

Clear Vision Area

No person who owns or occupies land at the intersection of two (2) or more highways may place or grow any tree, shrub, plant, fence or other structure within the sight triangle above an elevation such that an eye one (1) metre above the surface elevation on one highway cannot see an object one (1) metre above the surface elevation of the other highway as shown on the site triangle on Figure 1. The Ministry of Transportation and Infrastructure is the final authority for sight distance on the roads under their jurisdiction and for the purpose of subdivision.





SIGHT TRIANGLE (Figure 1)

Site Areas

- 1 There shall be no minimum site area for trails, parks, playgrounds and unattended public utility buildings and structures.
- 2 The minimum lot size for a parcel subdivided under Section 514 of the *Local Government Act* shall be the minimum site area of the zone in which the parcel is located unless otherwise stated.
- Despite any other provision of this bylaw, where a parcel of land is located in the Agricultural Land Reserve as identified under the *British Columbia Agricultural Land Commission Act*, no subdivision shall be permitted without approval from the Agricultural Land Commission.
- 4 Despite any provision of this bylaw, any lot located on any land rated as an 'E' or 'P' on a Non Standard Flood & Erosion Area under any applicable Regional District of Central Kootenay Floodplain Management Bylaw currently in effect for this area and

- amendments thereto cannot be further subdivided unless flood protective works are constructed to an appropriate standard as determined by the authority having jurisdiction and maintained by an ongoing authority.
- 5 Lots that are shown on a plan duly filed in the Land Title Office, which have less than the minimum site area required in this bylaw may be used for any permitted use in the zone where the lot is located provided that the method by which sewage is to be disposed of complies with any restrictions set out under any regulation under the Public Health Act and provided that all other requirements applicable to the zone can be met.
- 6 Despite any other provision of this bylaw, no subdivision shall be permitted where the proposed lots cannot each accommodate two (2) full septic systems as determined by the Interior Health Authority where no community sewer system is in place.
- 7 No newly created lot shall be bisected by a legally dedicated road.

Reduction of Minimum Lot Areas

- 1 Where two or more contiguous lots registered prior to adoption of this bylaw have less than the minimum lot size required by this bylaw, the lots may be consolidated into fewer lots than exist at the time of application as long as no new lot created is smaller than any previously existing lot.
- Where it is not possible to create a lot that has the minimum lot size required for a zone, the minimum lot size requirement may be reduced where the proposed subdivision involves any one of the following and meets local health authority requirements:
 - a. a boundary adjustment that does not create, or make it possible to create additional lots to those that exist at the time of application;
 - b. a lot that, at the time of adoption of this bylaw, is divided by a highway or forest service road and where the boundaries of the highway or road will be the boundaries of the proposed lots; or
 - a lot where two or more single detached, duplex or combination of single detached and duplex dwellings existed prior to adoption of this bylaw except within any agricultural zone;
 - d. Deleted by Bylaw 2680.
- 3 The minimum lot area for a lot created under Sections 603(1) and 603(2) shall be 0.2 hectares where serviced by a community water system and 0.4 hectares where not serviced by a community water system.

- Despite Section 603(3), where a dwelling has been constructed across a legal property line prior to the adoption of this bylaw, lot lines may be adjusted so as to allow property owners to legitimize the structure as long as no lot is reduced in lot size.
- A reduction of the minimum lot size for a single lot for subdivision within any Agricultural zone shall be permitted subject to:
 - a. the lot being no smaller than 0.4 hectares in area;
 - b. where the lot is serviced by a community water system; and
 - c. where the remainder of the lot is consolidated with an adjacent property that has an agricultural tax assessment from the British Columbia Assessment Authority or is within the ALR or created under Section 514 of the Local Government Act.

Subdivision Servicing Requirements

604

- All subdivisions shall comply with the provisions of the *Local Services Act* and the Subdivision Regulations thereto.
- All subdivisions shall be in full compliance with any Regional District of Central Kootenay Subdivision Bylaw currently in effect for the area.
- All subdivisions shall comply with the *Drinking Water Protection Act, the Public Health Act* and the *Environmental Management Act*.

Setback Requirements

- 1 Unless otherwise stated, no principal or accessory building or structure except a fence may be located within 7.5 metres of a front or exterior side lot line or within 2.5 metres of any other lot line.
- 2 Despite Section 605(1), buildings and structures shall be setback a minimum of fifteen (15) meres from lot lines adjacent to the Agricultural Land Reserve boundary.
- 3 Unless otherwise stated no portable sawmill may be located within 100 metres from a property line.
- 4 Despite Section 605(1), on all lots having a residential zone and are less than 0.2 hectares in area, the minimum setback to front or exterior lot lines shall be 4.5 metres.
- Despite Section 605(1), for all of Electoral Area F, unless otherwise stated in the zone, no principal or accessory building or structure except a fence may be located

within 4.5 metres of a front or exterior side lot line or within 2.5 metres of any other lot line.

Note: BC Building Code regulations may require greater setbacks than those identified in Section 605 and Section 606 of this bylaw.

Setback Exceptions

606

- 1 Where the top surface of an underground structure projects no more than 0.6 metre above the average finished ground elevation, that structure may be sited in any portion of a lot.
- 2 Freestanding lighting poles, warning devices, antennae, masts, solar collectors, utility poles, wires, and flagpoles up to ten (10) metres in height may be sited on any portion of a lot.
- Where chimneys, cornices, leaders, gutters, pilasters, belt courses, sills, bay windows, or ornamental features project beyond the face of the building, the minimum distance to an abutting lot line as permitted elsewhere in this bylaw may be reduced by not more than 0.6 metre providing such reduction shall apply only to the projecting feature.
- Where steps, eaves, sunlight control projections, canopies, balconies, or porches project beyond the face of a building, the minimum distance to an abutting front lot line as permitted elsewhere in this bylaw may be reduced by not more than 1.2 metres and the minimum distance to an abutting site lot line or rear lot line as permitted elsewhere in this bylaw may be reduced by not more than 0.6 metre provided such reduction shall apply only to the projecting feature.

Home Based Businesses

607 A Home Based Business, where permitted, is subject to the requirements that:

- 1 The proprietor resides on the subject property;
- 2 The activity shall be conducted in a dwelling unit or accessory building;
- The site area devoted to the Home Based Business, inclusive of external storage of materials, equipment or finished products, shall not exceed 100 square metres on any R1, R2, R3, R6, R7, MFR-F, HR-I, C5 and AG zoned lot;
- 4 The site area devoted to the Home Based Business, inclusive of external storage of materials, equipment or finished products, shall not exceed 200 square metres on any R4 zoned lot;

- No more than two (2) persons who are not a resident of the dwelling may be employed in the Home Based Business in on any R1, R2, R3, R6, R7, MFR-F, HR-I, C5 and AG zoned lot;
- No more than four (4) persons who are not a resident of the dwelling may be employed in the Home Based Business on a lot in the R4 zone;
- 7 No change is made in the external appearance of the building which would indicate that a Home Based Business is being conducted therein; except for one unilluminated sign not exceeding:
 - a. 0.4 square metre on a lot in the R1, MFR-F, R6 and R7 zones; or
 - b. 1.0 square metre on any R2, R3, R4, C5, HR-I and AG zoned lot.
- 8 External storage of materials, equipment or finished products shall be screened from view from adjacent properties and road right-of-ways;
- 9 There shall be minimal noise, traffic, vibration, smoke, odour, glare or electrical interference, or emissions other than that normally associated with a dwelling;
- 10 No dwelling unit or accessory building used for Home Based Businesses involving automotive mechanical or body repairs, electronic repairs, wood working, or iron working may be located within 15 metres of a lot line;
- 11 The maximum number of vehicles permitted for repair on any lot at any one time shall be limited to:
 - a. two (2) for lots zoned R1, R2, R6, R7, MFR-F, HR-I, C5; and
 - b. six (6) on any R3, R4, and AG zoned lot.
- 12 Home Based Businesses that include the caring of eight or less individuals at any one time as per the *Community Care and Assisted Living Act* shall be permitted;
- 12B Overnight accommodation shall not be permitted as a Home Based Business other than the care of six individuals or less as per the *Community Care and Assisted Living Act*:
- 13 No commodities may be offered for sale except those produced on the premises, with the exception of Electoral Area 'F' where commodities may be offered for sale, including those produced off the premises;
- 14 Two off-street parking spaces shall be provided in excess of those required for the dwelling unit.

Accessory Tourist Accommodation

- Accessory Tourist Accommodation operations where permitted are subject to the requirements that:
 - 1 The proprietor resides in the principal dwelling;
 - 2 No more than two (2) persons who are not a resident of the premises may be employed in the tourist accommodation operation;
 - 3 No change is made in the external appearance of the building, which indicates a Accessory Tourist operation is being conducted on the premises, except for one unilluminated sign not larger than:
 - a. 0.4 square metre on a lot zoned R1, R6, R7 or MFR-F; and
 - b. 1.0 square metre on any R2, R3, R4, C5, HR-I or AG zoned lot.
 - 4 Bed and Breakfast accessory tourist accommodation operations shall be confined to the principal dwelling;
 - No more than three (3) sleeping rooms with a maximum of eight (8) lodgers may be used for the bed and breakfast accessory tourist accommodation in a dwelling in any R1, R2, R3, R6, R7, HR-I, MFR-F and AG zoned lot;
 - 6 No more than four (4) sleeping rooms with a maximum of eight (8) lodgers may be used for the accessory tourist accommodation in a dwelling in the R4 and C5 zones;
 - Accessory tourist accommodation camping operations shall be limited to a maximum of six (6) campsites on any R3, R4 or C5 zoned lot;
 - (a) Accessory tourist accommodation camping operations shall be limited to a maximum of six (6) campsites on any AG lot provided that:
 - (i) All or part of the parcel on which the accommodation is located is classified as a farm under the Assessment Act,
 - (ii) Campsites are undeveloped outdoor sites with no individual sewage disposal, water and electrical hook-ups provided; and
 - (iii) The total developed area for communal sanitary and washing facilities, landscaping and access for the accommodation is less than 5% of the parcel.
 - Accessory tourist accommodation camping operations shall not be permitted on any lots zoned R1, R2, R6, R7, MFR-F or HR-I;

- 9 Accessory tourist accommodation camping operations shall only be permitted on lots 1.2 hectares or larger;
- 10 Subject to the requirements of the Interior Health Authority, accessory tourist camping operations shall be required to provide washroom facilities and may offer full or partial hook-ups, laundry facilities and other similar facilities;
- 11 Accessory tourist camping operations shall not include recreation centres, marinas, boat launches, retail stores and other similar facilities.

Storage

609 Except in the M2 and M3 zones, no lot may be used as a junkyard, auto wrecking yard or for the outdoor storage of more than two (2) wrecked vehicles in any R1, R2, R5 and R6 zones or more than six (6) wrecked vehicles in any R3, R4 and AG zone.

Uses Permitted in All Zones

- 610 The following uses shall be permitted in any zone:
 - 1 ecological and archeological conservation areas retained in their natural state;
 - 2 passive recreation for informal, low intensity recreation activities such as walking, hiking and biking trails and wildlife viewing platforms;
 - Park established by the Regional District of Central Kootenay, Provincial or Federal Government;
 - 4 Park established by Section 510 of the Local Government Act where the land is dedicated as park by a plan deposited in the Land Title Office;
 - 5 Fire halls; and
 - 6 Unattended public utility buildings and structures.

Shipping Containers

- 610A Shipping containers shall be permitted for use as accessory buildings subject to the requirements that:
 - The maximum number of shipping containers for storage or other accessory use permitted on a lot at any one time shall be limited to:
 - a. None for lots in any R1, R5, R6, R7, MFR-F, HR-I or ER zone;
 - b. One (1) for lots in any R2, C5, or I zone;
 - c. Two (2) for lots in any R3, R4, AG, C1, C2, C3, C6, M1 or M2 zone; and

- d. unlimited in other zones.
- 2 Any shipping container used as an unattended utility building or structure is exempt from the provisions of Section 610A(1).
- Any shipping container placed on a lot as an accessory building must comply with site coverage, siting, size and setback requirements for that zone.
- 4 Any shipping container used as an accessory building must be screened from view from the roadway(s) and adjacent residential properties using a landscape screen or fencing of a height no less than 2.5 metres.

Recreational Vehicles

610B

- 1 A recreational vehicle may be parked or stored on a property to a maximum of two (2) vehicles.
- 2 A recreational vehicle may only be used as temporary living or sleeping quarters as per Accessory Tourist Accommodation, Temporary Guest Accommodation and Campground regulations, but can not be connected to services associated with the principal or an accessory dwelling.
- 3 Notwithstanding 610B(2) a recreational vehicle may be used to provide temporary accommodation on a property during construction of a principal or accessory dwelling on a lot, provided that:
 - a. a building permit has been issued for the principal or accessory dwelling and the dwelling is under construction; and
 - b. the occupancy of the recreational vehicle shall not continue beyond commencement of occupancy of the permanent dwelling.

Parking Space Requirements

Off-street parking spaces for each building and use shall be provided in accordance with the following:

Application of Regulations

The Ministry of Transportation and Infrastructure standards for required parking spaces will apply when dealing with matters that are within its jurisdiction, such as highway access permits.

Regional District standards will apply with respect to the location, design and construction of the parking spaces. Regional District standards with respect to the required number of spaces will also apply in any situations where the Ministry of Transportation and Infrastructure standards are lower, or where the Ministry of Transportation and Infrastructure has no jurisdiction.

General Provisions

- Space for the off-street parking and loading of motor vehicles in respect of a class of building or use under this bylaw must be provided and maintained in accordance with the provisions of this bylaw except where the buildings and structures are intended to be accessed exclusively by hiking, skiing, snowmobile, horseback, boat or aircraft.
- The number of off-street parking and loading spaces for motor vehicles required for any use or class of building is calculated according to the table contained in this Section. In cases of mixed uses, the total requirements for off-street parking or off-street loading will be the sum of the requirements for the various uses calculated separately unless otherwise permitted. Required off-street parking spaces for one use will not be considered as required off-street parking spaces for any other use.
- In reference to a building or use permitted under this bylaw which is not specifically referred to in the table below, the number of off-street parking and loading spaces is calculated on the basis of the requirements for a similar class of building or use that is listed.
- Where the calculation of the required off-street parking or loading space results in a fraction, one parking space must be provided in respect of the fraction.
- Where seating accommodation is the basis for a unit of measurement under this section and consists of benches, pews, booths or similar seating accommodation, each 0.5 m of length of such seating shall be deemed to be one seat.
- 6 Off-street parking and loading spaces must be located on the same parcel as the building or use they serve unless a suitably zoned site is located within 50 metres of the site.
- Where some or all of the off-street parking is provided on a parcel other than that on which the use, building or structure being served is located, a covenant under Section 219 of the Land Title Act must be registered in the Land Title Office in favour of the Regional District of Central Kootenay against the parcel to be used for parking, reserving the off-street parking spaces that are not on the same parcel as the use, building or structure that they are intended to serve, for as long as that use, building or structure exists.
- 8 Off-Street Parking Space Standards
- 9 Off-street parking spaces shall be a minimum of 17.0 square metres and shall have at all times convenient, vehicular access to a public thoroughfare.
- 10 Each parking space shall have a length of not less than 5.8 metres and a width of not less than 2.6 metres and a height of not less than 2.2 metres.

- 11 Where a parking space abuts a wall along its side, the width of the parking space shall be increased by 0.6 metres from the minimum required.
- 12 Access and manoeuvring aisles must not be less than 3.6 metres for one-way traffic and 6.6 metres for two-way traffic.
- 13 Required parking and associated manoeuvring aisles in all Multi-Unit Residential, Commercial and Industrial zones shall be surfaced with either asphalt or concrete pavement, be adequately provided with lighting and drainage facilities, have access to and from highways and provide one (1) disabled person's parking space for every ten (10) parking spaces required.
- 14 In all parking areas containing more than five (5) parking spaces, every off-street parking space must have curbs, or wheel stops, to prevent vehicles from overhanging parcel lines, landscaped areas or walking corridors.
- 15 All parking areas must contain adequate provisions so that vehicles may turn around on the parcel.
- 16 All parking areas shall be so designed that motor vehicles do not back out onto a public road.
- 17 The maximum slope for the required off-street parking in all Multi-Unit Residential, Commercial and Industrial zones to accommodate more than 3 spaces is 6%. The maximum slope applies only to the area that provides the required parking spaces and not to the driveway providing access to the required parking spaces.
- 18 Excepting recreational vehicles (maximum two) and farm vehicles, not more than one (1) vehicle with a gross vehicle weight in excess of 4000 kg shall be permitted on a lot in a Residential or Agricultural zone at any time, except vehicles that are required for construction, repair, servicing or maintenance of a premises which may be on the lot during daylight hours.
- 19 Where off-street parking is required by this bylaw and where access for a person with disabilities is required, parking space(s) will be provided in accordance with the British Columbia Building Code and amendments thereto.
- 20 Where drive-through facilities are installed, there must be adequate magazine storage provided on the parcel to accommodate three (3) automobiles between the property line and the ordering station. Direct access to off-street parking spaces from the magazine storage is prohibited.

Off-Street Loading Facilities

612

Off-street loading facilities for commercial and industrial uses involving the receipt and delivery of goods or materials by vehicles shall be one (1) space for the first

1,200 m² of gross floor area or fraction thereof, plus an additional space for each additional 2,000 m² of gross floor area or fraction thereof.

2 Off-street loading facilities shall:

- a. be provided on the same parcel as the use it serves;
- b. be set back a minimum of six (6) metres from the designated fronting street;
- c. have a minimum of 30 m2 in area, at least three (3) metres in width and four (4) metres in height for each space;
- d. not project into any street, lane or public thoroughfare;
- e. have unobstructed vehicular access to a public street or lane;
- f. be located to the rear or side of a principal building if possible; and
- g. have a durable dust free surface.

Off-Street Parking and Loading Space Requirements

| Category | Type of Uses | Parking Spaces | Loading Spaces | Notes |
|-------------|---|---|-------------------|---|
| Residential | Single Detached Housing | 2 spaces | 0 | |
| | Duplex Housing | 4 spaces | 0 | |
| | Accessory Dwelling Unit | 1 space | 0 | |
| | Multi-Unit Housing | 1.2 spaces per dwelling unit | 0 | |
| | Accessory Home Based Business Use | 2 spaces | 0 | Plus required spaces for operator's residence |
| | Accessory Bed & Breakfast, Room & Board | 1 space per guest room / rental unit | 0 | Plus required spaces for operator's residence |
| | Accessory Produce Sales Use | 1 space per 20 m ² of floor area | 0 | Plus required spaces for |

| Category | Type of Uses | Parking Spaces | Loading Spaces | Notes |
|------------|---|--|-------------------|--|
| | | | | operator's residence |
| | Congregate/Seniors housing | 0.75 space per sleeping unit | 0 | |
| Commercial | All uses in a C zone, except as listed below | 4 spaces per 100 m2 of GFA | 0 | |
| | Building Supply, Garden Supply, Nursery | 1 spaces per 100 m2 of display, sales, greenhouse and storage area | 1 | Minimum 10 spaces per business |
| | Campground | 1 space per camp site | 0 | |
| | Childcare Centre | 4.4 spaces per 100 m2 of GFA | 0 | |
| | Food and Beverage Services | 1 space per 4 seats or 10 spaces per 100 m2 of customer service area, whichever is greater | 0 | |
| | Food and Beverage Services Drive- in/Take-out Only | 10 spaces | 0 | |
| | Gasoline Station, Auto Repair Shop, Auto-body Shop, Car Wash | 2 spaces per gasoline pump, 2 spaces per service bay and 2 spaces per 100 m2 or GFA | 0 | Minimum 5 spaces per business |
| | Golf Course | 6 spaces per hole | 0 | |
| | Golf Driving Range | 1 per tee plus 1 space per 2 employees | 0 | |
| | Hotel/Motel | 1 space per guest room plus 1 per 5 seats of 15 m2 of customer service area in any eating and drinking | 0 | Plus number of spaces required for each incidental use |

| Category | Type of Uses | Parking Spaces | Loading Spaces | Notes |
|----------|--|--|-------------------|----------------------------------|
| | | establishments with the motel | | |
| | Laundromats | 1 per 3 washing machines | 0 | |
| | Library, Museum, Art Gallery | 2.5 spaces per 100 m2 of GFA | 0 | |
| | Marina | 1 per 2 boat spaces plus 1 per 2 employees | 0 | |
| | Offices, Medical or Dental Offices | 3.4 spaces per 100 m2 of GFA | 0 | Minimum 5 spaces per building |
| | Outdoor Retail Sales, Public Market | 2 spaces per stall or sales area | 1 | |
| | Ski Resort | ½ space per person hourly lift capacity | 0 | |
| | Tourist Attraction | 1 per 4 persons capacity | 0 | |
| | Vehicle or Equipment Sales and Rental | 1 space per 70 m2 of Sales Floor Area, 1 per service bay plus 1 per 30 m2 of office area | 1 | Minimum 5 spaces per business |
| | Veterinarian, Animal Hospital, Kennel | 1 per 2 employees plus 3 per veterinarian | 0 | |
| Public | Assembly Hall, Auditorium, Convention Centre, Church, Theatre, Funeral Home, Clubhouse | 1 space per 5 seats of capacity or 10 per 100 m2 of floor area used for customers, patrons or clients, whichever is greater | 1 | |
| | Arena, Swimming Pool | 1 space per 5 seats plus 2 per 100 m2 of customer service area | 0 | |

| Category | Type of Uses | Parking Spaces | Loading Spaces | Notes |
|----------|----------------------------|--|-------------------|-------|
| | Beach, swimming | 1 per 10 m2 of developed beach above the natural boundary of the water body | 0 | |
| | Billiard Hall | 1 space per pool table plus 2 spaces per 100 m2 of GFA | 0 | |
| | Bowling Alley | 2 spaces per bowling alley plus 1 space per 100 m2 of GFA | 0 | |
| | College or University | 1 per 5 students and staff | 0 | |
| | Curling Rink | 4 spaces per curling sheet plus 1 space per 100 m2 of GFA | 0 | |
| | Hospital, Care Facility | 1 space per 4 beds, 1 space per 2 employees plus 10 spaces for doctors (hospitals only) | 0 | |
| | School (Elementary) | 2 spaces per classroom including gymnasium, assembly hall and library or 1.2 spaces employee, whichever is greater | 0 | |
| | School (Secondary) | 3 spaces per classroom including gymnasium, assembly hall and library or 1.2 spaces per employee plus 1 space per 10 students who are at Grade 11 or higher. | 0 | |

| Category | Type of Uses | Parking Spaces | Loading Spaces | Notes |
|------------|--|--|-------------------------|---|
| Industrial | All uses in an Industrial zone, except as listed below | 1.5 spaces per 100 m2 of GFA, 1 space/employee plus one space for every commercially licensed vehicle for that address | 1 | |
| | Auction Hall | 10 spaces per 100 m2 of GFA | 1 | |
| | Pulp Mill, Saw Mill, Particle Board Plant, Asphalt Plant, Concrete Batch Plant | 0.8 spaces per employee | 1 | |
| | Truck Repair Shop, Bulk Fuel Depot, Gasoline Key Lock | 1 space per 420 m2 of operation area | 1 | Operation area is defined as lot area minus areas used for parking facilities and landscaping |
| | Truck Terminal, Freight Station | 2 spaces | Truck Loading Bay | |

Keeping of Farm Animals

613

For the purposes of this Bylaw, Animal Units (A.U.) means equivalencies as indicated in the following table:

| Sheep | A.U. | Swine | A.U. |
|--------------------|------|--------------------------|-------|
| ewe | .14 | sow | .33 |
| yearling ewe | .10 | boar-young (18-90 kg) | .20 |
| lamb ewe | .07 | boar-mature | .33 |
| ram | .14 | gilt | .33 |
| yearling ram | .10 | bred gilt | .33 |
| lamb ram | .07 | weaner (less than 18 kg) | .10 |
| nursing lamb | .05 | feeder (18-91 kg) . | .20 |
| feeder lamb | .10 | suckling pig | .01 |
| breeding lamb | .10 | | |
| Cattle | A.U. | Poultry | A.U. |
| cow & calf | 1.00 | chickens | .015 |
| 2 yr. old | 1.00 | turkeys, raised | .0125 |
| yearling | .67 | turkeys, breeding stock | .02 |
| calf | .25 | geese | .02 |
| bull | 1.00 | ducks | .015 |
| Horses | A.U. | Other | A.U. |
| horse | 1.00 | goats | .14 |
| colts 1-2 years | .50 | rabbit | .025 |
| colts, under 1 yr. | .25 | mink | .025 |
| | | | |

Where the keeping of farm animals are permitted, the following provisions are required:

- a.On lots less than 0.4 hectares (1.0 acres), the total number of farm animals and poultry shall not exceed 0.5 animal units. No roosters will be permitted on lots less than 0.4 hectares (1.0 acres).
- b. On lots greater than 0.4 hectares (1.0 acre), the total number of farm animals and poultry shall not exceed two animal units per hectare. No building, structure or enclosure used for housing more than 0.5 animal units shall be located within 7.5 metres (25 feet) of a lot line.
- c. No drinking or feeding troughs or manure piles may be located within 7.5 metres (25 feet) of a lot line.
- d. Where the calculation of the number of animals results in a fraction, the result shall be rounded down.

Information note: Where a lot is smaller than 0.4 hectares (1 acre) in area, a maximum of 33 chickens could be kept (0.5 A.U. divided by 0.015 A.U. per chicken= 33.33 chickens). On a two hectare lot, 6 yearling cattle could be housed (2.0 A.U. divided by 0.67 A.U. times 2.0 hectares = 5.97 yearlings).

Hazard Land Development

Despite any other provisions of this bylaw, development on flood hazard lands should be flood proofed in accordance with those provisions specified in any applicable Regional District of Central Kootenay Floodplain Management Bylaw and amendments thereto. Subdivision potential may be limited by the Approving Officer due to site-specific hazards.

Manufactured Home Parks

614 Where a site contains two (2) or more manufactured homes and meets the density requirements of the R1, R2, R3, and R4 then the parcel is not a manufactured home park pursuant to this bylaw.

Agricultural Land Commission

Despite any other provision of this bylaw, development of lands within the Agricultural Land Reserve is subject to the *British Columbia Agricultural Land Commission Act*, Regulations and Orders.

Mining Activities

Any mineral or mining management activity relating to the exploration or production of minerals, sand, gravel, coal or quarries that is classified a 'mineral' under the *Mineral Tenure Act* or a 'mine' the *Mines Act* shall not be restricted by any terms or conditions of this bylaw so long as the Ministry of Energy, Mines and Petroleum Resources manages the activities and land for that purpose.

Signs

- 617 Unless otherwise prescribed in this bylaw, all signs are subject to the requirements that:
 - 1 No sign shall be located within 1.5 metres of any lot line.
 - 2 Signs shall be limited to the following;
 - a. A maximum height of 7.5 metres,
 - b. A maximum area of ten (10) square metres,
 - c. A maximum width of 1.5 metres, and
 - d. One sign for each public road access.
 - 3 Deleted by Bylaw 2680.
 - 4 Signs advertising community events or public service announcements or political campaign signs during an election are exempt from the requirements of Sections 618(1) and (2).

- 5 Signs associated with the operation of on-site businesses and activities such as parking, loading, vehicle movement, employee and visitor safety and other similar signs are exempt from the requirements of Sections 618(1) and (2).
- 6 Signs may be illuminated provided that glare is contained onsite when adjacent to any residential, agricultural, institutional, park and recreation zoned property.

Zone Designations

For the purpose of this bylaw, the land subject to regulation in this bylaw is divided into the following zones:

| ZONE | SHORT FORM |
|-----------------------------------|------------|
| Suburban Residential | R1 |
| Ootischenia Suburban Residential | R1A |
| Suburban Residential F | R1F |
| Suburban Residential K | R1K |
| Country Residential | R2 |
| Country Residential I | R2I |
| Country Residential K | R2K |
| Country Residential (South Arrow) | R2SA |
| Rural Residential | R3 |
| Rural Residential I | R3I |
| Rural Residential K | R3K |
| Rural Resource | R4 |
| Rural Resource K | R4K |
| Rural Resource (South Arrow) | R4SA |
| Manufactured Home Park | R5 |
| Multi-Unit Residential | R6 |
| High Density Residential F | R6F |
| Multi-Unit Residential - F | MFR-F |
| Seasonal Residential | R7 |
| Heritage Residential - I | HR-I |
| Agriculture 1 | AG1 |
| Agriculture 2 | AG2 |
| Agriculture 3 | AG3 |

| Agriculture 4 | AG4 |
|-------------------------------------|------|
| Agriculture 4 K | AG4K |
| Neighbourhood Commercial | C1 |
| General Commercial | C2 |
| Tourist Commercial | C3 |
| Small Scale Tourism Accommodation | C5 |
| Small Scale Tourism Accommodation K | C5K |
| Resort Commercial | C6 |
| Resort Commercial 2 | C7 |
| Light Industrial | M1 |
| Medium Industrial | M2 |
| Heavy Industrial | M3 |
| Industrial Logging | M4 |
| Industrial – Railway | M5 |
| Industrial – Airport | M6 |
| Institutional | 1 |
| Parks and Recreation | PR |
| Special Recreation 1 | PR1 |
| Open Space | OS |
| Quarry | Q |
| Environmental Reserve | ER |
| Forest Resource | FR |
| Comprehensive Development 1 | CD1 |
| Comprehensive Development 2 | CD2 |

Zone Boundaries

- 1 The extent of each zone is shown on Schedule 'A' Zoning Map, which is incorporated in and forms part of this bylaw.
- Where the zone boundary is designated as following a road allowance, creek or other body of water, the centre line of the road allowance, creek or body of water shall be the zone boundary.

- Where a zone boundary does not follow a legally defined line and where the distances are not specifically indicated, the location of the boundary shall be determined by scaling from the zoning sheets referred to in Section 620(1).
- 4 Any area not specifically shown on Schedule 'A' Zoning Map, shall be deemed to be zoned Open Space (OS).
- In circumstances where a single lot is located in more than one zone, the provisions of this Bylaw that regulate the use of land, buildings and structures; the density of the use of land, buildings, and structures; the siting, size, and dimension of buildings and structures, and uses permitted on the land; the location of uses on the land and within the building and structures; and the shape, dimension, and area of all parcels of land that may be created by subdivision; shall apply as if the zone boundary were a property line, and in the case of subdivision, be in compliance with the largest minimum area that applies to that lot or portion of the lot being created.

Landscaping Requirements - Applicability

- Due regard should be given to the following to incorporate landscaping into neighbourhood design:
 - 1 Provision of privacy for outdoor and indoor spaces through use of plant screens, walls or fences;
 - 2 Separation of distinct areas allocated to different types of activities;
 - 3 Reduction of glare or illumination from automobile traffic, street lighting or other sources;
 - 4 Direction of pedestrian circulation away from privacy areas onto designated paths with vegetation and varied paving textures;
 - 5 Curtailing erosion on steep grades;
 - 6 Control of noise from streets or activity areas;
 - 7 Environmental modification, such as the blocking of wind.

General Regulations for Landscaping

- In a multi-unit residential development including manufactured home parks, any part of a lot not used for structures and associated parking areas shall be fully landscaped and properly maintained as a landscaping area, or as undisturbed forest.
- At least 30 percent of the total area of any lot used for multi-unit residential purposes shall be maintained as open space landscaped area in a permeable state.
- Any off-street parking area, exterior display area or loading area on a lot used for Commercial or Industrial purposes shall:

- a. be provided with screening in the form of a fence not less than 1.5 metre in height or by a hedge not less than 1.5 metre in height at the time of planting where adjacent to a lot in any Residential zone; such screening shall be planted or installed so that no person shall be able to see through it;
- b. be separated from any directly abutting lot in any Residential zone and from any adjoining highway other than a lane, by a fully and suitably landscaped and properly maintained strip not less than 1.5 metres in width.
- Where any lot is used for commercial, industrial and institutional purposes, any part of such lot that is not used for buildings, exterior display areas, parking or loading facilities shall be maintained as a landscaped area, or as undisturbed forest.
- Where any off-street parking area for four (4) or more vehicles is located within 4.5 metres of a front or exterior side lot line, it shall be screened by an evergreen hedge not less than 1.5 metre in height at the time of planting. The minimum width of soil area for the hedge shall be 0.75 metres. The hedge shall be planted one (1) metre from curbs or wheel stops.
- The design, installation and maintenance of any landscaping area or screen should be in conformity with the current specifications of the 'British Columbia Landscape Standard' prepared by the B.C. Society of Landscape Architects and the B.C. Nursery Trades Association.
- 7 In the Quarry zone, a landscape screen or a continuous three (3) metre high opaque fence shall be maintained within the 100 metre setback required for any processing operation.

Development Permit Variances

Pursuant to Section 489 of the *Local Government Act*, setback and height variances may be approved by the Regional District on a Development Permit where community plan objectives for the form and character of commercial, industrial and multi-unit housing developments can be achieved provided that no siting variances cross a property line.

Accessory Dwelling Units

- 623 An accessory dwelling unit is subject to the following regulations:
 - 1 The maximum number of accessory dwelling units per lot is one.
 - 2 The minimum lot size for an accessory dwelling unit shall be 1.0 hectare.
 - 3 Notwithstanding section 623(b) secondary suites are permitted an all lots.
 - 4 The maximum gross floor area is 90.0 square metres.
 - 5 The maximum height is 8.0 metres.

- 6 The maximum number of storeys is 2.
- An accessory dwelling unit must be serviced by an on-site sewerage disposal system in accordance with the Sewerage System Regulations of the Public Health Act and it must be demonstrated that there is a suitable back up field area on the parcel unless a community sewer system is available in which case connection to the community sewer system is required.
- 8 An accessory dwelling unit is not permitted to be used as accessory tourist accommodation or a short term rental.
- 9 The accessory dwelling unit shall not be a recreational vehicle or other vehicle.
- 10 A secondary suite shall not be connected to a single detached house by a breezeway or carport.

DIVISION 7 SUBURBAN RESIDENTIAL (R1)

Permitted Uses

Land, buildings and structures in the Suburban Residential (R1) zone shall be used for the following purposes only:

Dwellings:

Single Detached Housing

Duplex Housing

Accessory Uses:

Accessory Buildings and Structures

Accessory Dwelling Unit

Accessory Tourist Accommodation

Home Based Business

Horticulture

Keeping of Farm Animals

Sale of Site Grown Farm Products

Development Regulations

701

1 The minimum lot size shall be required as follows:

Community Water Supply and Community Water On-Site Servicing Community Sewer System Supply Only Only 0.1 hectare 0.4 hectare 1.0 hectare

- 1B The maximum density is 2 dwelling units.
- 2 The maximum site coverage is 50 percent of the site area.
- 3 Buildings and structures shall not cover more than 33 percent of the site area.
- 4 The keeping of farm animals shall comply with the requirements of section 613 except that under all circumstances swine shall not be kept on any lot.
- 5 Farm animals and poultry shall be caged, fenced or housed at all times.
- 6 No principal building may exceed ten (10) metres in height.
- 7 The maximum height of any accessory building or structure shall not exceed 6 metres.
- 8 The maximum gross floor area of any accessory building or structure shall not exceed 100 square metres.
- 9 The cumulative gross floor area of all accessory buildings or structures shall no exceed 200 square metres.
- 10 Buildings and structures in the case of a lot that may be further subdivided shall be sited so as to facilitate the further subdivision of the lot or adjacent lots.

| 11 | Landscape screens or fences not exceeding a height of one (1) metre may be sited |
|----|--|
| | on any portion of a lot. |

| 12 | Fences not exceeding a height of two (2) metres may be sited to the rear of the |
|----|---|
| | required front lot line setback only. |

DIVISION 8 OOTISCHENIA SUBURBAN RESIDENTIAL (R1A)

Permitted Uses

800 Land, buildings and structures in the Ootischenia Suburban Residential (R1A) zone shall be used for the following purposes only:

Dwellings:

Single Detached Housing

Duplex Housing

Accessory Uses:

Accessory Buildings and Structures

Accessory Dwelling Unit

Accessory Tourist Accommodation

Home Based Business

Horticulture

Keeping of Farm Animals

Sale of Site Grown Farm Products

Development Regulations

801

1 The minimum lot size shall be required as follows:

Community Water Supply Only On-Site Servicing Only

0.2 hectare 1.0 hectare

- 1B The maximum density is 2 Dwelling Units.
- 2 The maximum site coverage is 50 percent of the site area.
- 3 Buildings and structures shall not cover more than 33 percent of the site area.
- 4 The keeping of farm animals shall comply with the requirements of section 613 except that under all circumstances swine shall not be kept on any lot.
- 5 Farm animals and poultry shall be caged, fenced or housed at all times.
- 6 No principal building may exceed ten (10) metres in height.
- 7 The maximum height of any accessory building or structure shall not exceed 6 metres.
- The maximum gross floor area of any accessory building or structure shall not exceed 100 square metres.
- 9 The cumulative gross floor area of all accessory buildings or structures shall no exceed 200 square metres.
- 10 Buildings and structures in the case of a lot that may be further subdivided shall be sited so as to facilitate the further subdivision of the lot or adjacent lots.
- 11 Landscape screens or fences not exceeding a height of one (1) metre may be sited on any portion of a lot.

12 Fences not exceeding a height of two (2) metres may be sited to the rear of the

required front lot line setback only.

DIVISION 9 SUBURBAN RESIDENTIAL F (R1F)

Permitted Uses

900 Land, buildings and structures in the Suburban Residential F (R1F) zone shall be used for the following purposes only:

Dwellings:

Single Detached Housing Duplex Housing One-Family

Accessory Uses:

Accessory Buildings and Structures

Accessory Dwelling Unit

Accessory Tourist Accommodation

Home Based Business

Horticulture

Keeping of Farm Animals

Sale of Site Grown Farm Products

Development Regulations

901

1 The lot size shall be required as follows:

Community Water Supply Community Water On-Site Servicing Only

and Community Sewer Supply Only

System

0.1 hectare 0.4 hectare 0.5 hectare

- 1B The maximum density is 2 Dwelling Units.
- 2 The maximum site coverage is 50 percent of the site area.
- 3 Buildings and structures shall not cover more than 33 percent of the site area.
- 4 Subdivision of lots between 0.5 hectares to 1.0 hectares are subject to a qualified professional assessment of on-site water and sewer capacity prior to approval.
- The keeping of farm animals shall comply with the requirements of section 613 except that under all circumstances swine shall not be kept on any lot.
- 6 Farm animals and poultry shall be caged, fenced or housed at all times.
- 7 No principal building may exceed ten (10) metres in height.
- 8 The maximum height of any accessory building or structure shall not exceed 6 metres.
- 9 The maximum gross floor area of any accessory building or structure shall not exceed 100 square metres.

- 10 The cumulative gross floor area of all accessory buildings or structures shall no exceed 200 square metres.
- 11 Buildings and structures in the case of a lot that may be further subdivided shall be sited so as to facilitate the further subdivision of the lot or adjacent lots.
- 12 Landscape screens or fences not exceeding a height of one (1) metre may be sited on any portion of a lot.
- 13 Fences not exceeding a height of two (2) metres may be sited to the rear of the required front lot line setback only.

DIVISION 10 SUBURBAN RESIDENTIAL K (R1K)

Permitted Uses

1000 Land, buildings and structures in the Suburban Residential K (R1K) zone shall be used for the following purposes only:

Dwellings:

Single Detached Housing

Duplex Housing

Accessory Uses:

Accessory Buildings and Structures

Accessory Dwelling Unit

Accessory Tourist Accommodation

Day Care Facility

Home Based Business

Horticulture

Keeping of Farm Animals

Sale of Site Grown Farm Products

Development Regulations

1001

1 The minimum lot size shall be required as follows:

Community Water Community On-Site Servicing

Supply and Community Water Supply Only

Sewer System

0.1 hectare 0.4 hectare 1.0 hectare

Only

- 1B The maximum density is 2 Dwelling Units.
- 2 The maximum site coverage is 50 percent of the site area.
- 3 Buildings and structures shall not cover more than 33 percent of the site area.
- 4 The keeping of farm animals shall comply with the requirements of section 613.
- 5 Farm animals and poultry shall be caged, fenced or housed at all times.
- 6 No principal building may exceed ten (10) metres in height.
- 7 The maximum height of any accessory building or structure shall not exceed 6 metres.
- 8 The maximum gross floor area of any accessory building or structure shall not exceed 100 square metres.
- 9 The cumulative gross floor area of all accessory buildings or structures shall no exceed 200 square metres.

| 10 Buildings and structures in the case of a lot that may be further subdivided shall be sited so as to facilitate the further subdivision of the lot or adjacent lots. | | | | |
|---|--|--|--|--|
| | | | | |
| | | | | |
| | | | | |
| | | | | |
| | | | | |
| | | | | |
| | | | | |
| | | | | |
| | | | | |
| | | | | |
| | | | | |
| | | | | |
| | | | | |
| | | | | |
| | | | | |
| | | | | |
| | | | | |
| | | | | |
| | | | | |

DIVISION 11 COUNTRY RESIDENTIAL (R2)

Permitted Uses

1100 Land, buildings and structures in the Country Residential (R2) zone shall be used for the following purposes only:

Dwellings:

Single Detached Housing Duplex Housing

Accessory Uses:

Accessory Buildings and Structures

Accessory Dwelling Unit

Accessory Tourist Accommodation

Home Based Business

Horticulture

Keeping of Farm Animals

Sale of Site Grown Farm Products

Portable Sawmills for processing of material harvested on site only

Development Regulations

- 1 The minimum lot size is 1.0 hectare.
- The minimum lot size for a parcel subdivided for a relative under Section 514 of the Local Government Act, with the approval of the Interior Health Authority shall be 0.8 hectare.
- 3 The maximum site coverage permitted shall be 50 percent of the lot area.
- 4 The keeping of farm animals shall comply with the requirements of section 613.
- 5 The maximum density is 2 Dwelling Units.
- 6 Buildings and structures in the case of a lot that may be further subdivided shall be sited so as to facilitate further subdivision of the lot or adjacent lots.
- 7 Portable Sawmills shall be located a minimum of 30 metres from any property line.
- 8 Deleted by Bylaw 2757.
- 9 The maximum height of any accessory building or structure shall not exceed 8 metres.
- 10 The maximum gross floor area of any accessory building or structure shall not exceed 200 square metres.
- 11 The cumulative gross floor area of all accessory buildings or structures shall not exceed 400 square metres.

Site Specific - Lot 13 District Lot 6300 Kootenay District Plan NEP21755 (PID 019-022-069) from Country Residential (R2) to Country Residential (R2) 'site specific' to enable a second dwelling to be constructed up to a maximum height of 6.5 meters, with a minimum 6.5 meter setback from a front lot line of and a minimum 5 meter setback from an interior side lot line.

DIVISION 12 COUNTRY RESIDENTIAL I (R2I)

Permitted Uses

Land, buildings and structures in the Country Residential I (R2I) zone shall be used for the following purposes only:

Dwellings:

Single Detached Housing

Duplex Housing

Horticulture

Accessory Uses:

Accessory Buildings and Structures

Accessory Dwelling Unit

Accessory Tourist Accommodation

Home Based Business

Keeping of Farm Animals

Sale of Site Grown Farm Products

Portable Sawmills for processing of material harvested on site only

Development Regulations

- 1 The minimum lot size is 1.0 hectare.
- 2 The maximum density is 2 Dwelling Units.
- 3 The minimum lot size for a parcel subdivided for a relative under Section 514 of the Local Government Act with the approval of the Interior Health Authority shall be 0.8 hectare.
- 4 The maximum site coverage permitted shall be 50 percent of the lot area.
- 5 The keeping of farm animals shall comply with the requirements of section 613.
- 6 Portable sawmills shall be located a minimum of 30 metres from any property line.
- 7 Deleted by Bylaw 2757.
- 8 The maximum height of any accessory building or structure shall not exceed 8 metres.
- 9 The maximum gross floor area of any accessory building or structure shall not exceed 200 square metres.
- 10 The cumulative gross floor area of all accessory buildings or structures shall not exceed 400 square metres.

DIVISION 13 COUNTRY RESIDENTIAL K (R2K)

Permitted Uses

1300 Land, buildings and structures in the Country Residential K (R2K) zone shall be used for the following purposes only:

Dwellings:

Single Detached Housing

Duplex Housing

Horticulture

Accessory Uses:

Accessory Buildings and Structures

Accessory Dwelling Unit

Accessory Tourist Accommodation

Day Care Facility

Home Based Business

Keeping of Farm Animals

Sale of Site Grown Farm Product

Temporary Guest Accommodation as per Section 1303

Development Regulations

1301

- 1 The minimum lot size is 1.0 hectare.
- The minimum lot size for a parcel subdivided for a relative under Section 514 of the Local Government Act with the approval of the Interior Health Authority shall be 0.8 hectare.
- 3 The maximum site coverage permitted shall be 50 percent of the lot area.
- 4 The keeping of farm animals shall comply with the requirements of section 613.
- 5 The maximum density is 2 Dwelling Units.
- 6 Buildings and structures in the case of a lot that may be further subdivided shall be sited so as to facilitate further subdivision of the lot or adjacent lots.
- 7 The maximum height of any accessory building or structure shall not exceed 8 metres.
- 8 The maximum gross floor area of any accessory building or structure shall not exceed 200 square metres.
- The cumulative gross floor area of all accessory buildings or structures shall not exceed 400 square metres.

1302 Deleted by Bylaw 2958.

Temporary Guest Accommodation

- Subject to compliance with the requirements of the Interior Health Authority for sewage disposal and water supply, one cabin per lot for the temporary accommodation of guests is permitted as an accessory use to single detached housing or duplex housing subject to the following:
 - a. the minimum site area for the guest cabin shall be 1.4 hectares; and
 - b. a maximum gross floor area for a cabin of 100 square metres.
- 2 Subject to section 1301 (1), a recreation vehicle may be used for temporary guest accommodation provided that no more than two (2) recreation vehicles shall be located on a lot and recreation vehicles shall be required to be licensed and remain mobile consistent with the original design of the vehicle, and a recreation vehicle that has its wheels or towing hitch removed, or is placed on footings or foundation, or includes additions such as porches, decks or a roof structure or in any way is altered or situated so as to be permanently affixed to the lot shall be considered a dwelling or guest cabin.
- 3 The minimum separation distance between a guest cabin, inclusive of attached decks and porches, and another dwelling shall be three (3) metres.
- 4 Each guest cabin or recreation vehicle that is used as temporary guest accommodation shall have sufficient site area to accommodate two (2) off-street parking spaces.
- 5 Temporary Guest Accommodation cabins or recreational vehicles shall not be used as rental accommodation.
- A Temporary Guest Accommodation use and an Accessory Tourist Accommodation Use cannot be operated on the same lot at the same time.

DIVISION 14 COUNTRY RESIDENTIAL SA (R2SA – South Arrow)

Permitted Uses

Land, buildings and structures in the Country Residential (R2SA – South Arrow) zone shall be used for the following purposes only:

Dwellings:

Single Detached Housing

Duplex Housing

Horticulture

Accessory Uses:

Accessory Buildings and Structures

Accessory Dwelling Unit

Accessory Tourist Accommodation

Home Based Business

Keeping of Farm Animals

Sale of Site Grown Farm Products

Portable Sawmills for processing of material harvested on site only

Temporary Guest Accommodation as per Section 1402

Development Regulations

- 1 The minimum lot size is 1.0 hectare.
- The minimum lot size for a parcel subdivided for a relative under Section 514 of the Local Government Act with the approval of the Interior Health Authority shall be 0.8 hectare.
- 3 The maximum site coverage permitted shall be 50 percent of the lot area.
- 4 The keeping of farm animals shall comply with the requirements of section 613.
- 5 The maximum density is 2 Dwelling Units.
- 6 Buildings and structures in the case of a lot that may be further subdivided shall be sited so as to facilitate further subdivision of the lot or adjacent lots.
- 7 The maximum height of any accessory building or structure shall not exceed 8 metres.
- The maximum gross floor area of any accessory building or structure shall not exceed 200 square metres.
- The cumulative gross floor area of all accessory buildings or structures shall not exceed 400 square metres.

Temporary Guest Accommodation

- Subject to compliance with the requirements of the Interior Health Authority for sewage disposal and water supply, one (1) cabin per lot for the temporary accommodation of guests is permitted as an accessory use to a to a single detached housing or duplex housing subject to the following:
 - a. the minimum site area for the guest cabin shall be 1.4 hectares; and
 - b. a maximum gross floor area per cabin of 75 square metres.
- Subject to section 1402(1), a recreation vehicle may be used for temporary guest accommodation provided that no more than two (2) recreation vehicles shall be located on a lot and recreation vehicles shall be required to be licensed and remain mobile consistent with the original design of the vehicle, and a recreation vehicle that has its wheels or towing hitch removed, or is placed on footings or foundation, or includes additions such as porches, decks or a roof structure or in any way is altered or situated so as to be permanently affixed to the lot shall be considered a dwelling or guest cabin.
- 3 The minimum separation distance between a guest cabin, inclusive of attached decks and porches, and another dwelling shall be three (3) metres.
- 4 Each guest cabin or recreation vehicle that is used as temporary guest accommodation shall have sufficient site area to accommodate two (2) off-street parking spaces.
- 5 Temporary guest accommodation cabins or recreation vehicles shall not be used as rental accommodation.
- A Temporary Guest Accommodation use and an Accessory Tourist Accommodation Use cannot be operated on the same lot at the same time.

DIVISION 15 RURAL RESIDENTIAL (R3)

Permitted Uses

1500 Land buildings and structures in the Rural Residential (R3) zone shall be used for the following purposes only:

Dwellings:

Single Detached Housing

Duplex Housing

Horticulture

Veterinary Clinics

Accessory Uses:

Accessory Buildings and Structures

Accessory Dwelling Unit

Accessory Tourist Accommodation

Home Based Business

Keeping of Farm Animals

Micro Cultivation, Cannabis

Micro Processing, Cannabis

Nursery, Cannabis

Sale of Site Grown Farm Products

Portable Sawmills for processing of material harvested on site only

Site Specific – Part E ½ of N ½ of DL 11917 Animal Physical Rehabilitation Facility

Site Specific – LOT 3 DISTRICT LOTS 4599 AND 14972 KOOTENAY DISTRICT PLAN 11552 (PID 012-727-253)

- Accessory Uses:
 - Kennel

SUBJECT TO:

- 1 The kennel being limited to a maximum of nine (9) dogs; and,
- 2 Kennel structures being a minimum of 7.5 metres from interior lot lines.

Development Regulations

- 1 The minimum lot size is 2.0 hectares.
- 2 The maximum site coverage permitted shall be 50 percent of the lot area.
- 3 The keeping of farm animals shall comply with the requirements of section 613.
- 4 The maximum density is 2 Dwelling Units.

- 5 Buildings and structures in the case of a lot that may be further subdivided shall be sited so as to facilitate the further subdivision of the lot or adjacent lots.
- 6 Portable sawmills shall be located a minimum of 30 metres from any property line.
- 7 Deleted by Bylaw 2757.
- An animal rehabilitation facility shall be limited to a parcel no less than 8 hectares (20 acres); no more than 15 animals on the premises at any time; and animals are to be confined within a building between the hours of 9:00 pm and 6:00 am.
- 9 The maximum height of any accessory building or structure shall not exceed 8 metres.
- 10 The maximum footprint of any accessory building or structure shall not exceed 250 square metres.
- 11 The cumulative gross floor area of all accessory buildings or structures shall not exceed 500 square metres.
- 12 Any building or structure for the purposes of cannabis micro cultivation, cannabis micro processing or cannabis nurseries shall be a minimum of 15 metres from all property lines, with the exception of a structure that has a base entirely of soil which may be located within 7.5 metres of a property line.
- 13 Cannabis micro cultivation, cannabis micro processing or cannabis nursery shall not be permitted in a dwelling place.

DIVISION 16 RURAL RESIDENTIAL I (R3I)

Permitted Uses

1600 Land, buildings and structures in the Rural Residential I (R3I) zone shall be used for the following purposes only:

Dwellings:

Single Detached Housing

Duplex Housing

Horticulture

Veterinary Clinics

Accessory Uses:

Accessory Buildings and Structures

Accessory Dwelling Unit

Accessory Tourist Accommodation

Home Based Business

Micro Cultivation, Cannabis

Micro Processing, Cannabis

Nursery, Cannabis

Keeping of Farm Animals

Sale of Site Grown Farm Products

Portable Sawmills for processing of material harvested on site only

Development Regulations

- 1 The minimum lot size is 2.0 hectares.
- 2 The maximum density is 2 Dwelling Units.
- The minimum lot size for a parcel subdivided for a relative under Section 514 of the Local Government Act, with the approval of the Interior Health Authority shall be 1.6 hectares.
- 4 The maximum site coverage permitted shall be 50 percent of the lot area.
- 5 The keeping of farm animals shall comply with the requirements of section 613.
- 6 Buildings and structures in the case of a lot that may be further subdivided shall be sited so as to facilitate the further subdivision of the lot or adjacent lots.
- 7 Deleted by Bylaw 2757.
- 8 Portable sawmills shall be located a minimum of 30 metres from any property line.
- 9 The maximum height of any accessory building or structure shall not exceed 8 metres.

- 10 The maximum footprint of any accessory building or structure shall not exceed 250 square metres.
- 11 The cumulative gross floor area of all accessory buildings or structures shall not exceed 500 square metres.
- Any building or structure for the purposes of cannabis micro cultivation, cannabis micro processing or cannabis nurseries shall be a minimum pf 15 metres from all property lines, with the exception of a structure that has a base entirely of soil which may be located within 7.5 metres of a property line.
- 13 Cannabis micro cultivation, cannabis micro processing or cannabis nursery shall not be permitted in a dwelling place.

DIVISION 17 RURAL RESIDENTIAL K (R3K)

Permitted Uses

1700 Land, buildings and structures in the Rural Residential K (R3K) zone shall be used for the following purposes only:

Dwellings:

Single Detached Housing

Duplex Housing

Horticulture

Veterinary Clinics

Accessory Uses:

Accessory Buildings and Structures

Accessory Dwelling Unit

Accessory Tourist Accommodation

Home Based Business

Micro Cultivation, Cannabis

Micro Processing, Cannabis

Nursery, Cannabis

Keeping of Farm Animals

Sale of Site Grown Farm Products

Small Scale Wood Product Manufacturing subject to Section 1702

Temporary Guest Accommodation subject to Section 1703

Development Regulations

- 1 The minimum lot size is 2.0 hectares.
- 2 The maximum site coverage permitted shall be 50 percent of the lot area.
- 3 The keeping of farm animals shall comply with the requirements of section 613.
- 4 Buildings and structures in the case of a lot that may be further subdivided shall be sited so as to facilitate the further subdivision of the lot or adjacent lots.
- 5 The maximum density is 2 Dwelling Units.
- 6 Deleted by Bylaw 2757.
- 7 The maximum height of any accessory building or structure shall not exceed 8 metres.
- 8 The maximum footprint of any accessory building or structure shall not exceed 250 square metres.

- 9 The cumulative gross floor area of all accessory buildings or structures shall not exceed 500 square metres.
- 10 Any building or structure for the purposes of cannabis micro cultivation, cannabis micro processing or cannabis nurseries shall be a minimum of 15 metres from all property lines, with the exception of a structure that has a base entirely of soil which may be located within 7.5 metres of a property line.
- 11 Cannabis micro cultivation, cannabis micro processing or cannabis nursery shall not be permitted in a dwelling place.

Small Scale Wood Product Manufacturing

- 1702 A small scale wood product manufacturing operation is subject to the following requirements:
 - 1 The minimum lot size shall be 2.0 hectares.
 - The sawmill is limited to a band sawmill powered by an engine of no more than 42 Horsepower.
 - 3 The property owner will continue to reside in the principal residence on the property.
 - 4 Despite the site area requirements detailed elsewhere in the R3K Zone, the maximum area used for a small scale wood processing business, including external storage shall not exceed 0.4 hectares.
 - Any portion of a property used for a small scale wood product manufacturing use shall be located a minimum of 30 metres from any property line.
 - 6 No more than three (3) persons who are not residents of the principal dwelling may be employed in the business.
 - 7 External storage of materials, mill and other equipment, finished product and parking shall be screened from view from adjacent residential uses and road right-of-ways with a landscape screen of no less than 1.8 metres in height.
 - 8 No commodities may be offered for sale except those produced on the premises.
 - 9 There shall be minimal noise, traffic, vibration, smoke, odour, glare or electrical interference or emissions other than that normally associated with a dwelling.
 - 10 Operation of the sawmill shall be limited to between the hours of 8:00 a.m. and 6:00 p.m. Monday through Saturday.

- 11 There shall be no operation of the small scale wood product manufacturing operation on Sundays or Statutory Holidays.
- 12 Access to the small scale wood products manufacturing site shall minimize the impact of any related traffic on neighbouring properties and have approval from the applicable authorities.
- 13 Any sawmill operation under this section may be subject to an annual inspection to ensure compliance with the zoning bylaw.

Temporary Guest Accommodation

- Subject to compliance with the requirements of the Interior Health Authority for sewage disposal and water supply, two (2) cabins per lot for the temporary accommodation of guests is permitted as an accessory use to a single detached housing or duplex housing to the following:
 - a. the minimum site area for the guest cabin shall be 1.4 hectares; and
 - b. a maximum gross floor area for a cabin of 100 square metres.
- Subject to section 1703(1), a recreation vehicle may be used for temporary guest accommodation provided that no more than two (2) recreation vehicles shall be located on a lot and recreation vehicles shall be required to be licensed and remain mobile consistent with the original design of the vehicle, and a recreation vehicle that has its wheels or towing hitch removed, or is placed on footings or foundation, or includes additions such as porches, decks or a roof structure or in any way is altered or situated so as to be permanently affixed to the lot shall be considered a dwelling or guest cabin.
- 3 The minimum separation distance between a guest cabin, inclusive of attached decks and porches, and another dwelling shall be three (3) metres.
- 4 Each guest cabin or recreation vehicle that is used as temporary guest accommodation shall have sufficient site area to accommodate two (2) off-street parking spaces.
- 5 Temporary Guest Accommodation cabins or recreational vehicles shall not be used as rental accommodation.
- A Temporary Guest Accommodation use and an Accessory Tourist Accommodation Use cannot be operated on the same lot at the same time.

DIVISION 18 RURAL RESOURCE (R4)

Permitted Uses

1800 Land, buildings and structures in the Rural Resource (R4) zone shall be used for the following purposes only:

Dwellings:

Single Detached Housing

Duplex Housing

Horse Riding Stables and Boarding Stables

Horticulture

Kennels

Veterinary Clinics

Accessory Uses:

Accessory Buildings and Structures

Accessory Dwelling Unit

Accessory Tourist Accommodation

Home Based Business

Micro Cultivation, Cannabis

Micro Processing, Cannabis

Nursery, Cannabis

Keeping of Farm Animals

Sale of Site Grown Farm Products

Portable Sawmills

Development Regulations

- 1 The minimum lot size is 2.0 hectares.
- 2 The maximum site coverage permitted shall be 50 percent of the lot area.
- 3 The keeping of farm animals shall comply with the requirements of section 613.
- 4 The maximum density is 2 Dwelling Units.
- 5 Buildings and structures in the case of a lot that may be further subdivided shall be sited so as to facilitate the further subdivision of the lot or adjacent lots.
- 6 Portable Sawmills shall be located a minimum of 30 metres from any property line.
- 7 The minimum setback for a kennel shall be 30 metres from any lot line.
- 8 Deleted by Bylaw 2757.

- 9 The maximum height of any accessory building or structure shall not exceed 8 metres.
- 10 The maximum footprint of any accessory building or structure shall not exceed 250 square metres.
- 11 The cumulative gross floor area of all accessory buildings or structures shall not exceed 500 square metres.
- 12 Any building or structure for the purposes of cannabis micro cultivation, cannabis micro processing or cannabis nurseries shall be a minimum pf 15 metres from all property lines, with the exception of a structure that has a base entirely of soil which may be located within 7.5 metres of a property line.
- 13 Cannabis micro cultivation, cannabis micro processing or cannabis nursery shall not be permitted in a dwelling place.

DIVISION 19 RURAL RESOURCE K (R4K)

Permitted Uses

1900 Land, buildings and structures in the Rural Resource (R4K) zone shall be used for the following purposes only:

Dwellings:

Single Detached Housing

Duplex Housing

Horse Riding Stables and Boarding Stables

Horticulture

Kennels

Veterinary Clinics

Accessory Uses:

Accessory Buildings and Structures

Accessory Dwelling Unit

Accessory Tourist Accommodation

Home Based Business

Keeping of Farm Animals

Micro Cultivation, Cannabis

Micro Processing, Cannabis

Nursery, Cannabis

Sale of Site Grown Farm Products

Portable Sawmills

Temporary Guest Accommodation as per Section 1902

Development Regulations

- 1 The minimum lot size is 2.0 hectares.
- 2 The maximum site coverage permitted shall be 50 percent of the lot area.
- 3 The keeping of farm animals shall comply with the requirements of section 613.
- 4 The maximum density is 2 Dwelling Units.
- 5 Buildings and structures in the case of a lot that may be further subdivided shall be sited so as to facilitate the further subdivision of the lot or adjacent lots.
- 6 Portable Sawmills shall be located a minimum of 30 metres from any property line.
- 7 The minimum setback for a kennel shall be 30 metres from any lot line.
- 8 The maximum height of any accessory building or structure shall not exceed 8 metres.

- 9 The maximum footprint of any accessory building or structure shall not exceed 250 square metres.
- 10 The cumulative gross floor area of all accessory buildings or structures shall not exceed 500 square metres.
- 11 Any building or structure for the purposes of cannabis micro cultivation, cannabis micro processing or cannabis nurseries shall be a minimum pf 15 metres from all property lines, with the exception of a structure that has a base entirely of soil which may be located within 7.5 metres of a property line.
- 12 Cannabis micro cultivation, cannabis micro processing or cannabis nursery shall not be permitted in a dwelling place.

Temporary Guest Accommodation

- Subject to compliance with the requirements of the Interior Health Authority for sewage disposal and water supply one (1) cabin per lot for the temporary accommodation of guests is permitted as an accessory use to a single detached housing or duplex housing subject to a maximum gross floor area of 75 square metres.
- 2 Cabins used as temporary guest accommodation may be located on existing lots less than the two (2) hectares minimum site area required pursuant to section 1901(1) provided that the subject lot has a minimum site area of 1.4 hectares.
- 3 Subject to section 1902(1), a recreation vehicle may be used for temporary guest accommodation provided that:
 - a. no more than two (2) recreation vehicles shall be located on a lot;
 - b. recreation vehicles shall be required to be licensed and remain mobile consistent with the original design of the vehicle; and
 - c. a recreation vehicle that has its wheels or towing hitch removed, or is placed on footings or foundation, or includes additions such as porches, decks or a roof structure or in any way is altered or situated so as to be permanently affixed to the lot shall be considered a dwelling or guest cabin.
- 4 The minimum separation distance between a guest cabin, inclusive of attached decks and porches, and another dwelling shall be three (3) metres.
- 5 Each guest cabin or recreation vehicle that is used as temporary guest accommodation shall have sufficient site area to accommodate two (2) off-street parking spaces.
- 6 Temporary guest accommodation cabins or recreation vehicles shall not be used as rental accommodation.

| 7 | A Temporary Guest Accommodation use and an Accessory Tourist Accommodation Us cannot be operated on the same lot at the same time. | | |
|---|--|--|--|
| | | | |
| | | | |
| | | | |
| | | | |
| | | | |
| | | | |
| | | | |
| | | | |
| | | | |
| | | | |
| | | | |
| | | | |
| | | | |
| | | | |
| | | | |
| | | | |
| | | | |
| | | | |
| | | | |
| | | | |

DIVISION 20 RURAL RESOURCE (R4SA – South Arrow)

Permitted Uses

2000 Land, buildings and structures in the Rural Resource (R4SA – South Arrow) zone shall be used for the following purposes only:

Dwellings:

Single Detached Housing

Duplex Housing

Horse Riding Stables and Boarding Stables

Horticulture

Kennels

Veterinary Clinics

Accessory Uses:

Accessory Buildings and Structures

Accessory Dwelling Unit

Accessory Tourist Accommodation

Home Based Business

Keeping of Farm Animals

Micro Cultivation, Cannabis

Micro Processing, Cannabis

Nursery, Cannabis

Sale of Site Grown Farm Products

Portable Sawmills

Temporary Guest Accommodation as per Section 2002

Development Regulations

- 1 The minimum lot size is 2.0 hectares.
- 2 The maximum site coverage permitted shall be 50 percent of the lot area.
- 3 The keeping of farm animals shall comply with the requirements of Section 613.
- 4 The maximum density is 2 Dwelling Units.
- 5 Buildings and structures in the case of a lot that may be further subdivided shall be sited so as to facilitate the further subdivision of the lot or adjacent lots.
- 6 Portable Sawmills shall be located a minimum of 30 metres from any property line.
- 7 The minimum setback for a kennel shall be 30 metres from any lot line.
- 8 The maximum height of any accessory building or structure shall not exceed 8 metres.

- 9 The maximum footprint of any accessory building or structure shall not exceed 250 square metres.
- 10 The cumulative gross floor area of all accessory buildings or structures shall not exceed 500 square metres.
- Any building or structure for the purposes of cannabis micro cultivation, cannabis micro processing or cannabis nurseries shall be a minimum pf 15 metres from all property lines, with the exception of a structure that has a base entirely of soil which may be located within 7.5 metres of a property line.
- 12 Cannabis micro cultivation, cannabis micro processing or cannabis nursery shall not be permitted in a dwelling place.

Temporary Guest Accommodation

- Subject to compliance with the requirements of the Interior Health Authority for sewage disposal and water supply one (1) cabin per lot for the temporary accommodation of guests is permitted as an accessory use to a single detached housing or duplex housing subject to a maximum gross floor area of 75 square metres.
- 2 Cabins used as temporary guest accommodation may be located on existing lots less than the two (2) hectares minimum site area required pursuant to Section 2001(1) provided that the subject lot has a minimum site area of 1.4 hectares.
- 3 Subject to section 2002(1), a recreation vehicle may be used for temporary guest accommodation provided that:
 - a. no more than two (2) recreation vehicles shall be located on a lot;
 - b. recreation vehicles shall be required to be licensed and remain mobile consistent with the original design of the vehicle; and
 - c. a recreation vehicle that has its wheels or towing hitch removed, or is placed on footings or foundation, or includes additions such as porches, decks or a roof structure or in any way is altered or situated so as to be permanently affixed to the lot shall be considered a dwelling or guest cabin.
- 4 The minimum separation distance between a guest cabin, inclusive of attached decks and porches, and another dwelling shall be three (3) metres.
- 5 Each guest cabin or recreation vehicle that is used as temporary guest accommodation shall have sufficient site area to accommodate two (2) off-street parking spaces.

| 6 | Temporary guest accommodation cabins or recreation vehicles shall not be used as rental accommodation. |
|---|---|
| 7 | A Temporary Guest Accommodation use and an Accessory Tourist Accommodation Use cannot be operated on the same lot at the same time. |

DIVISION 21 MANUFACTURED HOME PARK (R5)

Permitted Uses

2100 Land, buildings and structures in the Manufactured Home Park (R5) zone shall be used for the following purposes only:

Manufactured Home Park
Accessory Uses:
Accessory Buildings and Structures

Development Regulations

- 1 Manufactured Home Parks shall comply with all applicable regulations in any applicable Mobile Home Park bylaw or Manufactured Home Park Bylaw adopted by the Board.
- 2 Landscaping shall be provided in accordance with sections 621 and 622.

DIVISION 22 MULTI-UNIT RESIDENTIAL (R6)

Permitted Uses

2200 Land, buildings and structures in the Multi-Unit Residential (R6) zone shall be used for the following purposes only:

Dwellings:

Single Detached Housing Duplex Housing Multi-Unit Housing

Accessory Uses:

Accessory Buildings and Structures Accessory Dwelling Unit Accessory Tourist Accommodation Home Based Business Horticulture

Development Regulations

2201

1 The minimum site area for the following uses shall be required as follows:

| | Community Water Supply and Community Sewer System | Community Water Supply Only | On-Site Servicing Only |
|--|---|--------------------------------|---------------------------|
| Single Detached or Duplex Housing | 0.1 hectare | 0.8 hectare | 1.0 hectare |
| Multi-Unit Housing (per dwelling unit) | 300 square metres | 0.1 hectare | 0.4 hectare |

- 2 The maximum site coverage permitted shall be 50 percent of the lot area.
- 3 Landscaping shall comply with all applicable requirements of sections 621 and 622.
- 4 The minimum lot size for subdivision shall be as follows:

| Community Water Supply and | Community Water | On-Site Servicing Only |
|----------------------------|-----------------|------------------------|
| Community Sewer System | Supply Only | |
| 0.1 hectare | 0.8 hectare | 1.0 hectare |

DIVISION 23 HIGH DENSITY RESIDENTIAL (R6F)

Permitted Uses

2300 Land, buildings and structures in the High Density Residential (R6F) zone shall be used for the following purposes only:

Dwellings:

Single Detached Housing

Accessory Uses:

Accessory Buildings and Structures

Secondary Suite

Development Regulations

2301

1 The minimum lot size for the following uses shall be required as follows:

| Community Water Supply | Community Water | On-Site Servicing Only |
|------------------------|-----------------|------------------------|
| and Community Sewer | Supply Only | |
| System | | |

400 square metres 0.2 hectare 1.0 hectare

- 1B The maximum density is 2 Dwelling Units.
- 2 The maximum site coverage permitted shall be 60 percent of the lot area.
- 3 The minimum lot width shall be no less than 12 metres except those lots located on a radii and the minimum lot depth shall be no less than 25 metres.
- 4 Development in this zone may be subject to the requirements of a Development Permit.

DIVISION 24 MULTI-UNIT RESIDENTIAL - F (MFR-F)

Permitted Uses

2400 Land, buildings and structures in the Multi-Unit Residential – F (MFR-F) zone shall be used for the following purposes only:

Dwellings:

Single Detached Housing

Duplex Housing

Multi-Unit Housing

Accessory Uses:

Accessory Buildings and Structures

Accessory Dwelling Unit

Accessory Tourist Accommodation

Day Care Facility

Home Based Business

Horticulture

Keeping of Farm Animals

Sale of Site Grown Farm Products

Development Regulations

2401

1 The minimum site area for Multi-Unit Residential – F (MFR-F) shall be a follows:

| | Community Water Supply and Community Sewer System | Community Water Supply Only | On-Site Servicing Only |
|-------------------------------------|---|-----------------------------------|---------------------------|
| First Dwelling Unit | 0.25 hectare | 0.25 hectare | 1.0 hectare |
| Each Additional Dwelling Unit | 200 square metres | 400 square metres | 0.1 hectare |

2 The minimum lot size for subdivision shall be as follows:

| Community Water Supply and Community Sewer System | Community Water Supply Only | On-Site Servicing Only |
|---|--------------------------------|---------------------------|
| 0.5 hectare | 0.5 hectare | 1.0 hectare |

| 3 | 3 Lot coverage by all permitted uses, buildings and structures shall not exceed 5 percent of the lot area. | | |
|---|--|--|--|
| | | | |
| | | | |
| | | | |
| | | | |
| | | | |
| | | | |
| | | | |
| | | | |
| | | | |
| | | | |
| | | | |
| | | | |
| | | | |
| | | | |
| | | | |
| | | | |
| | | | |
| | | | |

DIVISION 25 SEASONAL RESIDENTIAL (R7)

Permitted Uses

2500 Land, buildings and structures in the Seasonal Residential (R7) zone shall be used for the following purposes only:

Dwellings:

Single Detached Housing

Duplex Housing

Horticulture

Accessory Uses:

Accessory Buildings and Structures

Accessory Dwelling Unit

Accessory Tourist Accommodation

Home Based Business

Keeping of Farm Animals

Sale of Site Grown Farm Products

Development Regulations

2501

1 The minimum lot size shall be required as follows:

Community Water Supply Community Water On-Site Servicing Only

and Community Sewer Supply Only

System

0.1 hectare 0.4 hectare 1.0 hectare

- 1B The maximum density is 2 Dwelling Units.
- 2 The maximum site coverage is 50 percent of the site area.
- 3 Buildings and structures shall not cover more than 33 percent of the site area.
- 4 The keeping of farm animals shall comply with the requirements of section 613 except that under all circumstances swine shall not be kept on any lot.
- 5 Farm animals and poultry shall be caged, fenced or housed at all times.
- 6 No principal building may exceed ten (10) metres in height.
- No accessory buildings or structures may exceed six (6) metres in height; except towers, retaining walls, radio and television antennae, chimneys, flag poles, lighting poles and scenery lofts.

- 8 The maximum size of any accessory building shall not exceed 54 square metres. A maximum of one accessory building is permitted on lots less than 2000 square metres.
- 9 Buildings and structures in the case of a lot that may be further subdivided shall be sited so as to facilitate the further subdivision of the lot or adjacent lots.
- 10 Landscape screens or fences not exceeding a height of one (1) metre may be sited on any portion of a lot.
- 11 Fences not exceeding a height of two (2) metres may be sited to the rear of the required front lot line setback only.
- 12 Single Detached Housing may be used for short term rentals.

DIVISION 26 HERITAGE RESIDENTIAL – I (HR-I)

Permitted Uses

2600 Land, buildings and structures in the Heritage Residential – I (HR-I) zone shall be used for the following purposes only:

Dwellings:

Single Detached Housing

Duplex Housing

Accessory Uses:

Accessory Buildings and Structures

Accessory Dwelling Unit

Accessory Tourist Accommodation

Home Based Business

Horticulture

Keeping of Farm Animals

Sale of Site Grown Farm Products

Development Regulations

- 1 The minimum lot size is 1.0 hectare.
- 1B The maximum density is 2 Dwelling Units.
- 2 Development in this zone shall be subject to the requirements of a restrictive covenant.
- 3 The maximum site coverage is 50 percent of the site area.
- 4 The keeping of farm animals shall comply with the requirements of Section 613 except that under all circumstances swine shall not be kept on any lot.
- 5 Farm animals and poultry shall be caged, fenced or housed at all times.
- 6 All activity shall take place in a principal building or accessory building and there shall be no outdoor storage of vehicles or other material unless otherwise provided through the restrictive covenant.
- 7 Landscape screens or fences not exceeding a height of one (1) metre may be sited on any portion of a lot.
- 8 Fences not exceeding a height of two (2) metres may be sited to the rear of the required front lot line setback only.

DIVISION 27 AGRICULTURE 1 (AG1)

Permitted Uses

Subject to the *British Columbia Agricultural Land Commission Act, Agricultural Land Reserve Use Regulation* and Orders, land, buildings and structures in the Agriculture 1 (AGI) zone shall be used for the following purposes only:

Agriculture

All activities designated as "Farm Use" as defined in the *Agricultural Land Commission* Act and Part 2 of the *Agricultural Land Reserve Use Regulation* as amended or replaced from time to time

Single Detached Housing

Kennel

Micro Cultivation, Cannabis

Micro Processing, Cannabis

Nursery, Cannabis

Standard Cultivation, Cannabis

Standard Processing, Cannabis

Veterinary Clinic (may require ALC non-farm use approval)

Accessory Uses:

- Accessory Buildings or Structures
- Accessory Dwelling Unit
- Accessory Tourist Accommodation
- Farm Product Processing of farm product from another parcel in the Regional District of Central Kootenay (may require ALC non-farm use approval)
- Home Based Business
- Portable Sawmills for processing of material harvested on site only
- Temporary Farm Worker Housing (may require ALC non adhering residential use approval)

Development Regulations

- The minimum lot size shall be 4.0 hectares in the Agricultural Land Reserve and
 0 hectares outside the Agricultural Land Reserve.
- 1B. The maximum density is 2 Dwelling Units.
- 2. The maximum site coverage permitted shall be 35 percent of the lot area

- unless an area not larger than 60 percent of the lot is covered with greenhouses.
- 3. The maximum Farm Residential Footprint shall be a maximum of 2000 square meters where one dwelling unit is permitted plus 500 square meters per additional permitted dwelling unit.
- 4. The maximum depth of the Farm Residential Footprint shall not exceed 60.0 metres measured from the Front Lot Line or Exterior Side Lot Line.
- 5. The Maximum Gross Floor Area of Single Detached Housing is 300.0 square metres.
- 6. Deleted by Bylaw 2958.
- 7. Temporary Farmworker Housing is permitted on a lot provided that all of the following apply:
 - a. the lot is classified as a farm under the Assessment Act;
 - b. the lot is larger than 1.2 hectares;
 - c. the minimum setback is 6.0 metres from the Front Lot Line and Exterior Lot Line and 15.0 metres from other lot lines; and
 - d. the minimum setback from the nearest exterior wall of a dwelling unit on another lot is 30.0 metres, or where a landscape screen comprised of a thick hedge of hardy shrubs or evergreen trees not less than 1.8 metres in height and 1.5 metres in width and maintained in a healthy growing condition is provided, the minimum setback from the nearest exterior wall of a dwelling unit shall not be required.
- 8. No building, structures or enclosures used for housing farm animals; no drinking or feeding troughs and no manure piles may be located within 5 metres of a lot line.
- 9. Section 2701(8) does not apply to fences adjacent to lot lines that are used for enclosures for the grazing of farm animals.
- 10. Farm Product processing that involves processing livestock:
 - a. must be located on a minimum 2 hectare site outside the Agricultural Land Reserve;
 - b. must be setback at least 7.5 metres from any lot line; and
 - c. must be located at least 30 metres from the nearest

business orresidence on another parcel.

11. The minimum setback for a kennel building shall be 7.5 metres from any lot line.

Cannabis Regulations

- 12. Any building or structure for the purposes of cannabis micro cultivation, cannabis micro processing or cannabis nurseries shall be a minimum of 15 metres from all property lines, with the exception of a structure that has a base entirely of soil which may be located within 7.5 metres of a property line.
- 13. Any building or structure for the purposes of cannabis standard cultivation or cannabis standard processing shall be a minimum of 30 metres from all property lines, with the exception of a structure that has a base entirely of soil which may be located within 7.5 metres of a property line.
- 14. The maximum height of any building or structure for the purposes of cannabis standard cultivation, cannabis standard processing, cannabis micro cultivation, cannabis micro processing or cannabis nurseries shall be 15 metres.
- 15. The maximum footprint of any building or structure for the purposes of cannabis standard cultivation, cannabis standard processing, cannabis micro cultivation, cannabis micro processing or cannabis nurseries shall not exceed 250 square metres.
- 16. The maximum gross floor area of any building or structure for the purposes of cannabis standard cultivation, cannabis standard processing, cannabis micro cultivation, cannabis micro processing or cannabis nurseries shall not exceed 600 square metres.

Cannabis Facilities may require the submission of a Notice of Intent to the ALC for the removal of soil or placement of fill.

DIVISION 28 AGRICULTURE 2 (AG2)

Permitted Uses

Subject to the *British Columbia Agricultural Land Commission Act, Agricultural Land Reserve Use Regulation* and Orders, land, buildings and structures in the Agriculture 2 (AG2) zone shall be used for the following purposes only:

Agriculture

All activities designated as "Farm Use" as defined in the *Agricultural Land*Commission Act and Part 2 of the *Agricultural Land Reserve Use Regulation* as amended or replaced from time to time

Single Detached Housing

Kennel

Micro Cultivation, Cannabis

Micro Processing, Cannabis

Nursery, Cannabis

Standard Cultivation, Cannabis

Standard Processing, Cannabis

Veterinary Clinic (may require ALC non-farm use approval)

Accessory Uses:

- Accessory Buildings or Structures
- Accessory Dwelling Unit
- Accessory Tourist Accommodation
- Farm Product Processing of farm product from another parcel in the Regional District of Central Kootenay (may require ALC non-farm use approval)
- Home Based Business
- Portable Sawmills for processing of material harvested on site only
- Temporary Farm Worker Housing (may require ALC non adhering residential use approval)

Development Regulations

2801

1. The minimum lot size shall be 8.0 hectares in the Agricultural Land Reserve and 4.0 hectares outside the Agricultural Land Reserve.

- 1B. The maximum density is 2 Dwelling Units.
- 2. The maximum site coverage permitted shall be 35 percent of the lot area unless an area not larger than 60 percent of the lot is covered with greenhouses.
- 3. The maximum Farm Residential Footprint shall be a maximum of 2000 square meters where one dwelling unit is permitted plus 500 square meters per additional permitted dwelling unit.
- 4. The maximum depth of the Farm Residential Footprint shall not exceed 60.0 metres measured from the Front Lot Line or Exterior Side Lot Line.
- 5. The Maximum Gross Floor Area of Single Detached Housing is 300.0 square metres.
- 6. Deleted by Bylaw 2958.
- 7. Temporary Farmworker Housing is permitted on a lot provided that all of the following apply:
 - a. the lot is classified as a farm under the Assessment Act;
 - b. the lot is larger than 1.2 hectares;
 - c. the minimum setback is 6.0 metres from the Front Lot Line and Exterior Lot Line and 15.0 metres from other lot lines; and
 - d. the minimum setback from the nearest exterior wall of a dwelling unit on another lot is 30.0 metres, or where a landscape screen comprised of a thick hedge of hardy shrubs or evergreen trees not less than 1.8 metres in height and 1.5 metres in width and maintained in a healthy growing condition is provided, the minimum setback from the nearest exterior wall of a dwelling unit shall not be required.
 - 8. No building, structures or enclosures used for housing farm animals; no drinking or feeding troughs and no manure piles may be located within 5.0 metres of a lot line.
 - 9. Section 2801(8) does not apply to fences adjacent to lot lines that are used for enclosures for the grazing of farm animals.
- 10. Farm Product processing that involves processing livestock:
- a. must be located on a minimum 2.0 hectare site Regional District of Central Kootenay Zoning Bylaw No. 1675, 2004 (Consolidated Version) Page 103 of 142

- outside the Agricultural LandReserve;
- b. must be setback at least 7.5 metres from any lot line; and
- must be located at least 30.0 metres from the nearest business or residence on another parcel.
- 11. The minimum setback for a kennel building shall be 7.5 metres from any lot line.

Cannabis Regulations

- 12. Any building or structure for the purposes of cannabis micro cultivation, cannabis micro processing or cannabis nurseries shall be a minimum of 15 metres from all property lines, with the exception of a structure that has a base entirely of soil which may be located within 7.5 metres of a property line.
- 13. Any building or structure for the purposes of cannabis standard cultivation or cannabis standard processing shall be a minimum of 30 metres from all property lines, with the exception of a structure that has a base entirely of soil which may be located within 7.5 metres of a property line.
- 14. The maximum height of any building or structure for the purposes of cannabis standard cultivation, cannabis standard processing, cannabis micro cultivation, cannabis micro processing or cannabis nurseries shall be 15 metres.
- 15. The maximum footprint of any building or structure for the purposes of cannabis standard cultivation, cannabis standard processing, cannabis micro cultivation, cannabis micro processing or cannabis nurseries shall not exceed 250 square metres.
- 16. The maximum gross floor area of any building or structure for the purposes of cannabis standard cultivation, cannabis standard processing, cannabis micro cultivation, cannabis micro processing or cannabis nurseries shall not exceed 600 square metres.
 - Cannabis Facilities may require the submission of a Notice of Intent to the ALC for the removal of soil or placement of fill.

DIVISION 29 AGRICULTURE 3 (AG3)

Permitted Uses

2900 Subject to the *British Columbia Agricultural Land Commission Act, Agricultural Land Reserve Use Regulation* and Orders, land, buildings and structures in the Agriculture 3 (AG3) zone shall be used for the following purposes only:

Agriculture

All activities designated as "Farm Use" as defined in the *Agricultural Land*Commission Act and Part 2 of the *Agricultural Land Reserve Use Regulation* as amended or replaced from time to time

Single Detached Housing

Kennel

Micro Cultivation, Cannabis

Micro Processing, Cannabis

Nursery, Cannabis

Standard Cultivation, Cannabis

Standard Processing, Cannabis

Veterinary Clinic (may require ALC non-farm use approval)

Accessory Uses:

- Accessory Buildings or Structures
- Accessory Dwelling Unit
- Accessory Tourist Accommodation
- Farm Product Processing of farm product from another parcel in the Regional District of Central Kootenay (may require ALC non-farm use approval)
- Home Based Business
- Portable Sawmills for processing of material harvested on site only
- Temporary Farm Worker Housing (may require ALC non adhering residential use approval)

Development Regulations

- 1. The minimum lot size shall be 60.0 hectares in the Agricultural Land Reserve and 8.0 hectares outside the Agricultural Land Reserve.
- 1B. The maximum density is 2 Dwelling Units.
- 2. The maximum site coverage permitted shall be 35 percent of the lot area

- unless an area not larger than 60 percent of the lot is covered with greenhouses.
- 3. The maximum Farm Residential Footprint shall be a maximum of 2000 square meters where one dwelling unit is permitted plus 500 square meters per additional permitted dwelling unit.
- 4. The maximum depth of the Farm Residential Footprint shall not exceed 60.0 metres measured from the Front Lot Line or Exterior Side Lot Line.
- 5. The Maximum Gross Floor Area of the Single Detached Housing is 375.0 square metres.
- 6. Deleted by Bylaw 2958.
- 7. Temporary Farmworker Housing is permitted on a lot provided that all of the following apply:
 - a. The lot is classified as a farm under the Assessment Act;
 - b. The lot is larger than 1.2 hectares;
 - c. The minimum setback is 6.0 metres from the Front Lot Line and Exterior Lot Line and 15.0 metres from other lot lines; and
 - d. The minimum setback from the nearest exterior wall of a dwelling unit on another lot is 30.0 metres, or where a landscape screen comprised of a thick hedge of hardy shrubs or evergreen trees not less than 1.8 metres in height and 1.5 metres in width and maintained in a healthy growing condition is provided, the minimum setback from the nearest exterior wall of a dwelling unit shall not be required.
- 8. No building, structures or enclosures used for housing farm animals; no drinking or feeding troughs and no manure piles may be located within 5 metres of a lot line.
- 9. Section 2901 (8) does not apply to fences adjacent to lot lines that are used for enclosures for the grazing of farm animals.
- 10. Farm Product processing that involves processing livestock:
 - a. must be located on a minimum 2 hectare site outside the Agricultural LandReserve;
 - b. must be setback at least 7.5 metres from any lot line; and

- c. must be located at least 30 metres from the nearest business orresidence on another parcel.
- 11. The minimum setback for a kennel building shall be 7.5 metres from any lot line.

Cannabis Regulations

- 12. Any building or structure for the purposes of cannabis micro cultivation, cannabis micro processing or cannabis nurseries shall be a minimum of 15 metres from all property lines, with the exception of a structure that has a base entirely of soil which may be located within 7.5 metres of a property line.
- 13. Any building or structure for the purposes of cannabis standard cultivation or cannabis standard processing shall be a minimum of 30 metres from all property lines, with the exception of a structure that has a base entirely of soil which may be located within 7.5 metres of a property line.
- 14. The maximum height of any building or structure for the purposes of cannabis standard cultivation, cannabis standard processing, cannabis micro cultivation, cannabis micro processing or cannabis nurseries shall be 15 metres.
- 15. The maximum footprint of any building or structure for the purposes of cannabis standard cultivation, cannabis standard processing, cannabis micro cultivation, cannabis micro processing or cannabis nurseries shall not exceed 250 square metres.
- 16. The maximum gross floor area of any building or structure for the purposes of cannabis standard cultivation, cannabis standard processing, cannabis micro cultivation, cannabis micro processing or cannabis nurseries shall not exceed 600 square metres.
 - Cannabis Facilities may require the submission of a Notice of Intent to the ALC for the removal of soil or placement of fill.

DIVISION 32 NEIGHBOURHOOD COMMERCIAL (C1)

Permitted Uses

3200 Land, buildings and structures in the Neighbourhood Commercial (C1) zone shall be used for the following purposes only:

Cannabis Retail Stores

Horticulture

Farmer's Market

Mixed Use Developments

Offices

Pubs

Personal Service Establishments

Recycling Depot

Restaurants

Retail Stores

Service Stations

Tourist Accommodation

Accessory Uses:

Accessory Buildings and Structures

Caretaker Suite

Development Regulations

3201

1 The minimum site area for each permitted use shall be provided as follows:

| | Community Water Supply and Community Sewer System | Community Water Supply Only | On-Site Servicing Only |
|--|--|--|---|
| Hotel, Motel, Lodge and Similar Uses | 0.2 hectares (first unit), 200 square metres for each additional sleeping or housekeeping unit | 0.4 hectares, 300 square metres for each additional sleeping unit, 400 square metres for each additional housekeeping unit | 1.0 hectare (up to 10 units), 600 square metres for each additional sleeping unit, 0.1 hectares for each additional housekeeping unit |
| All Other Uses | 0.4 hectare | 0.4 hectare | 1.0 hectare |

For Mixed Use Developments, the minimum site area restrictions identified above apply for each permitted principal use within the Mixed Use Development.

- 2 The maximum site coverage permitted shall be 50 percent of the lot area.
- 3 The maximum commercial floor area within all buildings on a lot shall be 500 square metres.
- 4 Landscaping shall comply with the requirements of sections 621 and 622.

DIVISION 33 GENERAL COMMERCIAL (C2)

Permitted Uses

3300 Land, buildings and structures in the General Commercial (C2) zone shall be used for the following purposes only:

Building and Plumbing Sales

Cannabis Retail Stores

Manufactured Home and Trailer Sales

Mixed Use Developments

Motor Vehicle Sales and Rentals

Offices

Plumbing, Heating and Glass Sales and Service

Personal Service Establishments

Recycling Depot

Repair Shops (enclosed) of:

boats and light marine equipment

awnings and canvas products

small equipment and machinery

automobiles

Restaurants

Retail Stores

Service Stations

Tourist Accommodation

Veterinary Clinics

Warehousing, restricted to:

mini warehouses

cold storage plants

feed and seed storage and distribution

Accessory Uses:

Accessory Buildings and Structures

Caretaker Suite

Development Regulations

3301

1 The minimum site area for each permitted use shall be provided as follows:

Community Water Supply and

Community Sewer

System

Community Water Supply Only

On-Site Servicing

Only

| 0.2 hectares (first | 0.4 hectares, 300 | 1.0 hectare (up to |
|---------------------|--|---|
| unit), 200 square | square metres for | 10 units), 600 |
| metres for each | each additional | square metres for |
| additional sleeping | sleeping unit, 400 | each additional |
| or housekeeping | square metres for | sleeping unit, 0.1 |
| unit | each additional | hectares for each |
| | housekeeping unit | additional |
| | | housekeeping unit |
| 0.4 hectare | 0.4 hectare | 1.0 hectare |
| | unit), 200 square metres for each additional sleeping or housekeeping unit | unit), 200 square metres for each additional sleeping or housekeeping unit square metres for each additional sleeping unit, 400 square metres for each additional housekeeping unit |

For Mixed Use Developments, the minimum site area restrictions identified above apply for each permitted principal use within the Mixed Use Development.

- 2 The maximum site coverage permitted shall be 50 percent of the lot area.
- 3 Landscaping shall comply with the requirements of sections 621 and 622.

DIVISION 34 TOURIST COMMERCIAL (C3)

Permitted Uses

Land, buildings and structures in the Tourist Commercial (C3) zone shall be used for the following purposes only:

Artisan Crafts Production and Sales

Campgrounds

Farmer's Market

Golf Courses

Horse Riding Arenas and Boarding Stables

Marinas

Mixed Use Developments

Museums

Personal Service Establishments

Pubs

Restaurants

Service Stations

Tourist Accommodation

Zoos

Accessory Uses to Tourist Accommodation:

laundromats

curio shops

convenience stores

Accessory Uses:

Accessory Buildings and Structures

Caretaker Suite

Development Regulations

3401

1 The minimum site area shall be provided as follows:

| | Community Water | Community Water | On-Site Servicing |
|-------------------|---------------------|--------------------|--------------------|
| | Supply and | Supply Only | Only |
| | Community Sewer | | |
| | System | | |
| Hotel, Motel, | 0.2 hectares (first | 0.4 hectares, 300 | 1.0 hectare (up to |
| Lodge and Similar | unit), 200 square | square metres for | 10 units), 600 |
| Uses | metres for each | each additional | square metres for |
| | additional sleeping | sleeping unit, 400 | each additional |
| | or housekeeping | square metres for | sleeping unit, 0.1 |
| | unit | each additional | hectares for each |
| | | housekeeping unit | additional |
| | | | housekeeping unit |

| Campgrounds | 2.0 hectares | 2.0 hectares | 2.0 hectares |
|----------------|--------------|--------------|--------------|
| All Other Uses | 0.4 hectare | 0.4 hectare | 1.0 hectare |

For Mixed Use Developments, the minimum site area restrictions identified above apply for each permitted principal use within the Mixed Use Development.

- 2 The maximum site coverage permitted shall be 50 percent of the lot area.
- 3 Landscaping shall comply with the requirements of sections 621 and 622.
- 4 Campgrounds adjacent to properties zoned for residential use must provide screening and buffering as follows:
 - a. Where a proposed campground is located adjacent to a R1, R2, R5, R6, R7, MFR-F or HRI zone, a minimum 7.5 metre wide buffer zone must be established.
 - b. Where a proposed campground is located adjacent to a R3 or R4 zone, a minimum 5.0 metre wide buffer zone must be established.

In each case landscaping within the buffer zone shall comply with the requirements of sections 621 and 622.

DIVISION 36 SMALL SCALE TOURISM ACCOMMODATION (C5)

Permitted Uses

3600 Land, buildings and structures in the Small Scale Tourism Accommodation (C5) zone shall be used for the following purposes only:

Dwellings:

Single Detached Housing

Duplex Housing

Rental Cabin for Tourist Accommodation

Accessory Uses:

Accessory Buildings and Structures

Accessory Tourist Accommodation

Home Based Business

Horticulture

Sale of Site Grown Farm Product

Development Regulations

- 1 The minimum lot size shall be 1.0 hectare.
- 2 The maximum permitted density for single detached housing, duplex housing and rental cabins for tourist accommodation shall be in conformance with the below site area requirements:

| | Community Water Supply and Community Sewer System | Community Water Supply Only | On-Site Servicing Only |
|--|--|--------------------------------|---------------------------|
| First Cabin or Dwelling Unit | 0.5 hectare | 0.5 hectare | 1.0 hectare |
| Each Additional Cabin or Dwelling Unit | 200 square metres | 400 square metres | 0.1 hectare |

- 3 Lot coverage by all permitted uses, buildings and structures shall not exceed 50 percent of the lot area.
- 4 There shall be a minimum distance of six (6) metres between any cabin or dwelling.
- 5 The maximum permitted floor area for any one (1) rental cabin or rental dwelling shall not exceed one hundred (100) square metres.

- 6 The property owner will continue to reside in the principal residence on the property.
- 7 Despite the site area requirements detailed, the maximum number of cabins permitted to be rented at any one time shall be five (5) and shall not include the principal residence.
- 8 One parking space per cabin shall be provided in addition to the requirements of section 611.

DIVISION 37 SMALL SCALE TOURISM ACCOMMODATION K (C5K)

Permitted Uses

3700 Land, buildings and structures in the Small Scale Tourism Accommodation (C5) zone shall be used for the following purposes only:

Dwellings:

Single Detached Housing

Duplex Housing

Rental Cabin or Dwelling for Tourist Accommodation

Accessory Uses

Accessory Buildings and Structures

Accessory Tourist Accommodation

Day Care Facility

Home Based Business

Horticulture

Keeping of Farm Animals

Sale of Site Grown Farm Products

Development Regulations

- 1 The minimum lot size shall be 1.0 hectare.
- 2 The maximum permitted density for single detached housing, duplex housing and rental cabins for tourist accommodation shall be in conformance with the below site area requirements:

| | Community Water Supply and Community Sewer System | Community Water Supply Only | On-Site Servicing Only |
|--|---|--------------------------------|---------------------------|
| First Cabin or Dwelling Unit | 0.5 hectare | 0.5 hectare | 1.0 hectare |
| Each Additional Cabin or Dwelling Unit | 200 square metres | 400 square metres | 0.1 hectare |

- 3 Lot coverage by all permitted uses, buildings and structures shall not exceed 50 percent of the lot area.
- 4 There shall be a minimum distance of six (6) metres between any cabin or dwelling.

- 5 The maximum permitted floor area for any one (1) rental cabin or rental dwelling shall not exceed one hundred (100) square metres.
- 6 The property owner will continue to reside in the principal residence on the property.
- 7 Despite the site area requirements detailed, the maximum number of cabins permitted to be rented at any one time shall be five (5) and shall not include the principal residence.
- 8 One parking space per cabin shall be provided in addition to the requirements of section 611.

DIVISION 38 RESORT COMMERCIAL (C6)

Permitted Uses

Land, building and structures in the Resort Commercial (C6) zone shall be used for the following purposes only:

Cluster Development
Single Detached Housing
Duplex Housing

Multi-Unit Housing

Lodges and Seasonal Resorts

Hotels

Cabins

Campgrounds

Pubs

Restaurants

Spa, Health Club and Wellness Facilities

Personal Service Establishments

Recreation Facilities including tennis, basketball, badminton and volley ball courts, bicycle, walking, cross country skiing, and horse riding trails, water craft facilities, playgrounds and other similar facilities but shall not include the following; a casino or similar gaming facility, off-road motorized recreation vehicle trails other than snow mobile trails, gun range, skeet shooting range or any activity that disturbs the peaceful enjoyment of the property by residents and tourists

Accessory Uses:

Maintenance and Infrastructure Buildings and Facilities Employee Accommodation.

Development Regulations

- All development in the C6 zone used for residential habitation and/or tourist accommodation, except where providing un-serviced campground sites, shall be serviced by a community water system and community sewer system installed, operated and maintained in accordance with Provincial requirements and regulations.
- 2 Development in this zone may be subject to the requirements of a Development Permit.
- Lot coverage meaning the area of a lot covered by buildings, structures, driveways, parking and loading areas and outdoor storage shall not exceed 50 percent of the lot area.

- 4 Unless otherwise stated in this bylaw, no building or structure except a fence may be located within:
 - a. 7.5 m (25 ft) of a front or exterior side lot line;
 - b. 2.5 m (8.2 ft) of any other lot line; and/or
 - c. a minimum separation distance of 6 metres (20 feet) shall be maintained between all buildings used for residential habitation or tourist accommodation.
- In addition to the parking requirements specified under sections 611 and 612, the following off-street parking requirements shall apply:

Single Detached Housing
Duplex Housing
Multi-Unit Housing
Cabins
Campground
1.5 parking stalls/unit
1.0 parking stalls/unit
1.0 parking stalls/cabin
1.0 parking stalls/site

- 6 Cluster development shall be defined as development consisting of a combination of single detached housing, duplex housing and/or cabins arranged in clusters with a minimum of four dwelling units.
- 7 All development shall be subject to the following minimum site area requirements:

Single Detached Housing 400 square metres (4306 square feet)
Duplex Housing 300 square metres (3229 square feet)
Cabins (no kitchen facility) 250 square metres (2691 square feet)

Campgrounds 0.4 hectare (1.0 acre)

Lodges, Seasonal Resorts and Hotels 60 units/hectare (24.3 units/gross acre)
Multi-Unit Housing 30 units/hectare (12.2 units/gross acre)

8 Excluding underground parking areas; no lodge, seasonal resort, hotel or multifamily dwelling building shall have a height greater than 25 metres (82 feet) above the natural ground elevation on which the building is located.

DIVISION 39 RESORT COMMERCIAL 2 (C7)

Permitted Uses

Land, building and structures in the Resort Commercial 2 (C7) zone shall be used for the following purposes only:

Cluster Development
Single Detached Housing
Duplex Housing

Multi-Unit Housing

Lodges and Seasonal Resorts

Hotels

Cabins

Campgrounds

Pubs

Restaurants

Spa, Health Club and Wellness Facilities

Personal Service Establishments

Recreation Facilities including tennis, basketball, badminton and volley ball courts, bicycle, walking, cross country skiing, and horse riding trails, water craft facilities, playgrounds and other similar facilities but shall not include the following; a casino or similar gaming facility, off-road motorized recreation vehicle trails other than snow mobile trails, gun range, skeet shooting range or any activity that disturbs the peaceful enjoyment of the property by residents and tourists

Accessory Uses:

Maintenance and Infrastructure Buildings and Facilities Employee Accommodation Small Scale Water Extraction and Sales

Development Regulations

- All development in the C7 zone used for residential habitation and/or tourist accommodation, except where providing un-serviced campground sites, shall be serviced by a community water system and community sewer system installed, operated and maintained in accordance with Provincial requirements and regulations.
- 2 Development in this zone may be subject to the requirements of a Development Permit.
- 3 Lot coverage meaning the area of a lot covered by buildings, structures, driveways, parking and loading areas and outdoor storage shall not exceed 50 percent of the lot area.

- 4 Unless otherwise stated in this bylaw, no building or structure except a fence may be located within:
 - a. 7.5 m (25 ft) of a front or exterior side lot line;
 - b. 2.5 m (8.2 ft) of any other lot line; and/or
 - c. a minimum separation distance of 6 metres (20 feet) shall be maintained between all buildings used for residential habitation or tourist accommodation.
- In addition to the parking requirements specified under sections 611 and 612, the following off-street parking requirements shall apply:

Single Detached Housing
Duplex Housing
Multi-Unit Housing
Cabins
Campground
1.5 parking stalls/unit
1.0 parking stalls/unit
1.0 parking stalls/cabin
1.0 parking stalls/site

- 6 Cluster development shall be defined as development consisting of a combination of single detached housing, duplex housing and/or cabins arranged in clusters with a minimum of four dwelling units.
- 7 All development shall be subject to the following minimum site area requirements:

Single Detached Housing 400 square metres (4306 square feet)
Duplex Housing 300 square metres (3229 square feet)
Cabins (no kitchen facility) 250 square metres (2691 square feet)

Campgrounds 0.4 hectare (1.0 acre)

Lodges, Seasonal Resorts and Hotels 60 units/hectare (24.3 units/acre)
Multi-Unit Housing 30 units/hectare (12.2 units/acre)

8 Excluding underground parking areas; no lodge, seasonal resort, hotel or multifamily dwelling building shall have a height greater than 25 metres (82 feet) above the natural ground elevation on which the building is located.

DIVISION 40 LIGHT INDUSTRIAL (M1)

Permitted Uses

4000 Land, buildings and structures in the Light Industrial (M1) zone shall be used for the following purposes only:

Building Supply Stores and Yards Car Washes Commercial Workshops: machine shops welding shops government garages and workshops Contractors' Offices, Shops and Yards Construction, Sales, Repair and Storage of: boats trailers prefabricated buildings **Food Processing** Licensed Medical Marihuana Research and Development Facility Light Manufacturing Including: finished wood products fibreglass products canvas products finished concrete products ceramic products Manufactured Home and Trailer Sales Micro Cultivation, Cannabis Micro Processing, Cannabis Nursery, Cannabis **Recycling Depot Repair Shops** Sales, Rental and Servicing of: motor vehicles equipment **Service Stations** Standard Cultivation, Cannabis Standard Processing, Cannabis Trucking Depot **Veterinary Clinics** Warehousing Mini Warehouses Accessory Uses:

Accessory Buildings and Structures

Business Office

Caretaker Suite

Site Specific - Lot 1, District Lot 787, Kootenay District Plan 18383 (PID 013-899-724) - Division 37 Light Industrial (M1), Permitted Uses, 3700, "Car Washes" and "Food Processing" be omitted as permitted uses

Site Specific – Portion of Lot 91, District Lot 4598, Kootenay District Plan 4924 (PID 009-597-581) – Division 37 Light Industrial (M1), Permitted Uses, 3700 with all permitted uses omitted, except for "Contractors' Offices, Shops and Yards" within a fully enclosed building, up to a maximum site coverage of 35 percent

Development Regulations

- 1 The minimum site area for each permitted use shall be one (1) hectare.
- 2 The maximum site coverage permitted shall be 50 percent of the lot area.
- 3 Excepting a fence, no building or structure may be located within:
 - a. 15 metres of the front or exterior side lot lines;
 - b. 4.5 metres of the rear or interior side lot lines; or
 - c. 25 metres of a rear or interior side lot line that abuts an agricultural or residential zone.
- 4 The maximum height of any structure on a lot shall be 15 metres.
- 5 Landscaping shall comply with the requirements of sections 621 and 622.
- 6 An Industrial Development Permit is required for developments on Industrial zoned land.

DIVISION 41 MEDIUM INDUSTRIAL (M2)

Permitted Uses

Land, buildings and structures in the Medium Industrial (M2) zone shall be used for the following purposes only:

All Uses Permitted in the Light Industrial (M1) Zone
Auto wrecking, Junkyards, Salvage and Scrap Metal Yards
Machine Shops and Parts Manufacturing
Sheet Metal Shops
Wood Product Manufacturing
Accessory Uses:
Accessory Buildings and Structures

Accessory Buildings and Structures Business Office Caretaker Suite

Development Regulations

- 1 The minimum site area for each permitted use shall be one (1) hectare.
- 2 The minimum site area for building supply stores and storage, trucking depots, warehousing, auto wrecking, junk yards, scrap metal yards and storage and wood product manufacturing shall have a minimum site area of 1.5 hectares.
- 3 The maximum site coverage permitted shall be 50 percent of the lot area for buildings and structures and 75 percent for outside storage of materials.
- 4 No building or structure except a fence may be located within:
 - a. 15 metres of the front or exterior side lot lines;
 - b. 4.5 metres of the rear or interior side lot lines; or
 - c. 25 metres of a rear or interior side lot line that abuts an agricultural or residential zone.
- 5 The maximum height of any structure on a lot shall be 15 metres.
- 6 Landscaping shall comply with the requirements of sections 621 and 622.
- 7 An Industrial Development Permit is required for developments on Industrial zoned land.

DIVISION 42 HEAVY INDUSTRIAL (M3)

Permitted Uses

4200 Land, buildings and structures in the Heavy Industrial (M3) zone shall be used for the following purposes only:

All Uses Permitted in the Light Industrial (M1) and Medium Industrial (M2) Zones Asphalt Plant
Concrete and Cement Manufacturing and Storage
Landfill
Waste Management Facilities
Accessory Uses:

Accessory Buildings and Structures Business Office Caretaker Suite

Development Regulations

- 1 The minimum site area for each permitted use shall be three (3) hectares.
- 2 The maximum site coverage permitted shall be 75 percent of the lot area unless otherwise approved by Interior Health.
- 3 No building or structure except a fence may be located within:
 - a. 15 metres of the front or exterior side lot lines,
 - b. 4.5 metres of the rear or interior side lot lines, or
 - c. 25 metres of a rear or interior side lot line that abuts an agricultural or residential zone.
- 4 No equipment or machinery that grades, washes, or crushes primary mineral resources shall operate or no concrete batch plant or asphalt processing plant shall be located within 75 metres of any lot line that abuts a Residential zone.
- 5 The maximum height of any structure on a lot shall be 15 metres.
- 6 Landscaping shall comply with all requirements of sections 621 and 622.
- 7 An Industrial Development Permit is required for developments on Industrial zoned land.

DIVISION 43 INDUSTRIAL - LOGGING (M4)

Permitted Uses

Land, buildings and structures in the Industrial Logging (M4) zone shall be used for the following purposes only:

Development Regulations

- 1 The minimum site area for each permitted use shall be two (2) hectares.
- 2 No equipment or machinery that is used in association with the grading of logs shall operate within 50 metres of any lot line that abuts a Residential zone.
- 3 Landscaping shall comply with all requirements of sections 621 and 622.
- 4 An Industrial Development Permit is required for developments on Industrial zoned land.

DIVISION 44 INDUSTRIAL - RAILWAY (M5)

Permitted Uses

Land, buildings and structures in the Industrial Railway (M5) zone shall be used for the following purposes only:

All Operations Necessary for the Operation of a Railway Recycling Depot Accessory Uses:

Accessory Buildings and Structures Caretaker Suite Warehousing

Development Regulations

- 1 The minimum site area for each permitted use shall be two (2) hectares.
- 2 An Industrial Development Permit is required for developments on Industrial zoned land.

DIVISION 45 INDUSTRIAL - AIRPORT (M6)

Permitted Uses

4500 Land, buildings and structures in the Industrial Airport (M6) zone shall be used for the following purposes only:

Airports

Recycling Depot

Uses, Buildings and Structures Accessory to Airports including sales of aircraft fuel, aircraft charter business, aircraft sales and repairs and flight training schools Accessory Uses:

Accessory Buildings and Structures Caretaker Suite

Development Regulations

- 1 The minimum site area for an airport is forty (40) hectares.
- 2 All buildings, structures and uses in conjunction with airports shall comply with the Federal Department of Transport regulations.
- The minimum site area for any other permitted use is one (1) hectare unless the site is serviced by a community water system whereby the minimum site area is 0.4 hectare.
- 4 An Industrial Development Permit is required for developments on Industrial zoned land.

DIVISION 46 INSTITUTIONAL (I)

Permitted Uses

Land, buildings and structures in the Institutional (I) zone shall be used for the following purposes only:

Cemeteries

Churches

Community Care Facilities

Community Halls

Convention Facilities

Day Care Centres

Educational Facilities

Farmer's Market

Group Care Facilities

Historic Interpretative Facilities (accessory uses include heritage restaurants, retail sales of heritage products, small scale manufacture of heritage products)

Hospitals

Quasi-Governmental Offices supporting permitted uses

Recycling Depot

Retreat Centre

Accessory Uses:

Accessory Buildings and Structures

Caretaker Suite

Site Specific - Lot 3, District Lot 302A, Kootenay District, Plan 1318, Except part included in Plan 12613 - Division 32, Institutional Permitted Uses, 3200, "Government Offices" be added as a permitted use.

Site Specific - Lot 1 District Lot 9156 Kootenay Land District Plan NEP6680 (PID 014-045-052) to reduce minimum parcel size to 0.2 hectares.

Site Specific - LOT A DISTRICT LOT 301A KOOTENAY DISTRICT PLAN 9317 {PIO: 013-130-871) the following provisions shall apply:

- i. The minimum parcel size for a daycare centre use shall be 0.08 hectares.
- ii. Notwithstanding Section 605 1 the minimum setbacks for the principal building shall be 4.5 metres from the front setback, 1.8 from the western exterior setback and 1.8 metres for the rear setback.
- iii. Notwithstanding the Table 'Off-Street Parking and Loading Space Requirements' the minimum number of off street parking spaces shall be 7.

Development Regulations

- 1 The minimum site area for each permitted use shall be one (1) hectare.
- 2 The maximum site coverage shall be 50 percent of the lot area.
- 3 The maximum size of accessory use structures for Historical Interpretative Facilities shall be 300 square metres.

DIVISION 47 PARK AND RECREATION (PR)

Permitted Uses

4700

Land, buildings and structures in the Park and Recreation (PR) zone shall be used for the following purposes only subject to compliance with the *Agricultural Land Commission Act, Regulations and Orders* where applicable:

Agriculture on Lands within the ALR

Campgrounds

Community Recreation Centres

Community Wharves and Boat Launches

Farmer's Market

Golf Courses

Natural and Historic Interpretation Facilities

Parks

Recreation Facilities

Accessory Uses:

Accessory Buildings and Structures

Concession Booth

Caretaker Suite

Development Regulations

4701

1 The minimum site area for each permitted use shall be two (2) hectares.

DIVISION 48 SPECIAL RECREATION 1 (PR1)

Permitted Uses

4800

Land, buildings and structures in the Special Recreation 1 (PR1) zone shall be used for the following purposes only:

Shooting Range (archery, firearms)

Accessory Uses:

Accessory Buildings and Structures

Club House(s)

Storage Facilities

Caretaker Suite

Development Regulations

- 1 The minimum site area shall be fifteen (15) hectares.
- 2 No person shall establish a rifle, archery, or trap and skeet range less than 25 metres from any property line.

DIVISION 49 OPEN SPACE (OS)

Permitted Uses

4900 Land, buildings and structures in the Open Space (OS) zone shall be used for the following purposes only:

Agriculture

Community Wharves & Boat Launches Commercial Back Country Recreation Fishing and Hunting Camps Outdoor Recreational Activities

Private Dock Adjacent to Upland Property

Resource Based Activities:

Accessory Buildings and Structures Resource Processing (as defined)

Forest Harvesting

Mineral Exploration and Mining

Development Regulations

4901

1 The minimum site area shall be fifteen (15) hectares.

DIVISION 50 QUARRY (Q)

Permitted Uses

5000 Land, buildings and structures in the Quarry (Q) zone shall be used for the following purposes only:

```
Concrete Batch Plant
Quarries
Asphalt Plant
Gravel Pits
Processing of Aggregate Mined On site:
    preliminary grading
    crushing
    screening
    washing
Accessory Uses:
    Accessory Buildings and Structures
    Business Office
    Caretaker Suite
```

Development Regulations

- 1 The minimum site area shall be five (5) hectares.
- 2 The minimum setback for any processing operation shall be 100 metres from any lot line.
- 3 Landscaping shall comply with the requirements of sections 621 and 622.

DIVISION 51 ENVIRONMENTAL RESERVE (ER)

Permitted Uses

5100 Land, buildings and structures in the Environmental Reserve (ER) Zone shall be used for the following purposes only:

Development Regulations

5101

1 The minimum site area for each permitted use shall be one (1) hectare.

DIVISION 52 FOREST RESOURCE (FR)

Permitted Uses

5200 Land, buildings and structures in the Forest Resource (FR) Zone shall be used for the following purposes only:

Agriculture
Back Country Recreation
Timber Production

Forage Production and Grazing by Livestock and Wildlife

A Use or Occupation authorized under the Coal Act, Geothermal Resources Act, Mineral

Tenure Act, Mines Act, or Petroleum and Natural Gas Act

Commercial Back Country Recreation

Accessory Uses:

Accessory Buildings and Structures Caretaker Suite

Development Regulations

5201

1 The minimum site area for each permitted use shall be ten (10) hectares.

DIVISION 53 COMPREHENSIVE DEVELOPMENT (CD1)

Permitted Uses

Land, buildings and structures in the Comprehensive Development (CD1) zone shall be used for the following purposes only:

Campground

Recreation Vehicle Storage

Forest Fire Attack Base including, office space, training facilities (indoor and outdoor), equipment storage (indoor and outdoor) vehicle storage

Accessory Uses to the forgoing including, buildings and uses associated with the campground operation and recreation vehicle storage operation, and buildings and uses associated with the Forest Fire Attack Base operation

Development Regulations

- 1 All development in the Comprehensive Development (CD1) zone shall be subject to the requirements of a Development Permit.
- 2 The minimum site area shall be 2 hectares.
- 3 The maximum site coverage shall be 75 percent of the site area. However, the maximum site area covered by all buildings and structures shall not exceed 50 percent of the site area.
- 4 Landscaping and fencing requirements shall be in accordance with Sections 621 and 622 of this bylaw or as specified in the Development Permit.
- Off-street parking and loading requirements, building setback and building height requirements, signs, exterior lighting, dust suppression requirements, road access requirements and the design and layout of internal service roads and lots, water and sewer service requirements and any other relevant site development matters shall be as specified in the Development Permit.

DIVISION 54 COMPREHENSIVE DEVELOPMENT (CD2)

Permitted Uses

Land, buildings and structures in the Comprehensive Development (CD2) zone shall be used for the following purposes only:

Mini Warehouses
Boat and Recreation Vehicle Storage
Moving Equipment Rental Operation
Forest Service Fire Attack Base Operation
Retail Convenience Store
Commercial Hall Rental

Accessory Uses to the foregoing including Caretaker Suite, office space related to the management of the Permitted Uses, and accessory buildings including utility buildings.

Development Regulations

- 1 All development in the Comprehensive Development (CD2) zone shall be subject to the requirements of a Development Permit.
- 2 The minimum site area shall be 1.5 hectares.
- The location and floor area associated with the following Permitted Uses; Mini Warehouses, Commercial Hall Rental, Retail Convenience Store and Forest Service Fire Attack Base Operation, shall be limited to renovations involving the former Pass Creek Elementary School building. The maximum gross floor area for these developments shall be limited to the floor area of the former Pass Creek School building plus an additional floor area equivalent to half of the gross floor area of the existing building. Furthermore, the construction of additional floor space for these Permitted Uses must be physically attached to the existing building.
- The site location and development requirements associated with Boat and Recreation Vehicle Storage and Moving Equipment Rental Operation shall be as specified in a Development Permit however, the total site area utilized for these Permitted Uses shall not exceed 0.4 hectare.
- Development associated with the Forest Service Fire Attack Base Operation may include office space, training facilities, service facilities for fire fighters and office staff, indoor and outdoor equipment storage areas, vehicle storage and parking areas but shall not include a heli-pad for use in conjunction with the Fire Attack Base Operation.
- The maximum site coverage shall be 75 percent of the site area however the maximum site area covered by all buildings and structures shall not exceed 50 percent of the site area.

- 7 Unless otherwise specified in a Development Permit; all buildings and structures except a fence shall be setback a minimum distance of 7.5 metres (25 feet) from all public roads and 2.5 metres (8.2 feet) from all other lot lines.
- 8 Unless otherwise specified in a Development Permit, landscaping and fencing requirements shall be in accordance with Section 621 and Section 622.
- 9 Off-street parking and loading requirements, building height requirements, signs, exterior lighting, hours of operation, road access requirements and the design and layout of internal service roads, water and sewer service requirements and other relevant site development matters shall be as specified in a Development Permit.